Supplement to the Port Townsend and Jefferson County Leader The Leader Jefferson County By The Numbers

"Local People Making International Products"

We are extremely proud of the nearly 300 men and women who make Port Townsend Paper a great place to work. Our roots run deep in the community with many of our families spanning back several generations. Port Townsend Paper has over 91 years of continuous operation and contributes over \$660 million to the Puget Sound Economy every year. We aren't just great at making paper, we actually feed back into the community; donating our time and resources at local events like the Rhododendron Festival and the Jefferson County Fair. And our employees donate thousands of hours of their time to volunteering for community projects and service organizations throughout Jefferson and Clallam County. We are proud to be part of this community, OUR community!










We are Port Townsend Paper, your friends and neighbors!

100 Mill Rd. Port Townsend

360-379-4224

www.ptpc.com







Dena Marlett -Lopez Branch Operations Manager



Sharon Bill Senior Customer Service Representative Service Representative



Autumn Wolfgang Customer

9500 Oak Bay Road, Ste. A Port Ludlow, WA 98365 360.437.8805 | soundcb.com



CONTENTS





Jefferson County Stats:

Square Miles: 1,804
Largest City: Port Townsend
County Seat: Port Townsend
Median Household Income: \$54,864
Cost of Living Index: 122.8
Average Home Price: \$299,500

Drive Times:

Port Townsend to Seattle: 3 hr.
Port Townsend to Spokane: 6.25 hr.
Port Townsend to Portland: 3.45 hr.

WA State Dept. of Commerce, 2018

4	JEFFERSON COUNTY
6	PORT TOWNSEND
8	PORT OF PT
10	CHIMACUM
11	QUILCENE
12	BRINNON
13	PORT HADLOCK
13	PORT LUDLOW
14	MARROWSTONE ISLAND
16-17	OLYMPIC PENINSULA
18	STUDENT SURVEYS
20	TOP BOOKS
21	TOP MOVIES
22	REAL ESTATE
22	LIFE, DEATH
22	AGRICULTURE
23	PROPERTY TAX
24	TRANSPORTATION
25	TRAILS
26	COUNTY CRIME
28	PT CRIME
28	WSP CRIME
29	LOCAL STATS
30	EMPLOYMENT



Published by the The Port Townsend Leader, LLC 226 Adams Street, Port Townsend WA 98368 360-385-2900 Copyright © 2018

Publisher: Lloyd Mullen

General Manger: Kelli Ameling

Newsroom: Copy editor: Dean Miller. Staff: Kirk Boxleitner,
Lily Haight, Chris McDaniel
Marketing: Amber Kurka, Andi Pistay
Classifieds: Jessica Hackett
Circulation: Stormy Yarbrough Front
Office Manager: Micah Harding
Production: Linda Hanlon, Rainier Powers
Accounting: Betty Grewell

Jefferson County

POPULATION

31,234 in 2017 **29,872** in 2010

GEOGRAPHY

Population per square mile: **16.6** *U.S. average* **87.4**

AGE

Under 5 years old: **3%**Under 18 years old: **12.3%**65 years and older: **35.6%**Female: **50.8%**

RACE

White alone: 91.5%
Black or African American: 1.1%
American Indian/Alaska Native: 2.3%
Asian alone: 1.9%
Hispanic or Latino: 3.6%
Two or more races: 3%
(Race data is for the entire county)

CHARACTERISTICS

Veterans: **4,129** Foreign born: **5.3%**

HOUSING

Housing units: **18,643** Owner occupied: **73.4%** Persons per household: **2.14**

EDUCATION

High school graduate or higher: **94.5**% Bachelor's degree or higher: **39.9**% U.S. average is 30.9% for a bachelor's degree

INCOME AND POVERTY

Median household income: **\$51,842** *U.S. average is \$57,652*Persons in poverty: **12.7**%



BUSINESSES

All firms, 2012: **4,347**Men-owned firms: **1,883**Women-owned firms: **1,608**

MARRIAGE LICENSES

233 issued in 2018

TYPE OF WORKERS

Private wage or salary: **53%**Government: **6%**Self-employed, not incorporated: **41%**

RENT

Median gross rent: **\$787 (2016)**

HOUSEHOLD INCOME

Jefferson County: **\$54,378 (2016)**Washington: **\$67,106**

MEDIAN HOUSE VALUE

Jefferson County: **\$331,317 (2016)** \$157,400 in 2000 Washington: **\$306,400**

Source: US Census Bureau, Washington State Department of Health and Jefferson County Auditor's office

COUNTY COMMISSIONERS



KATE DEAN Chair District 1



DAVID SULLIVAN Commissioner



GREG BROTHERTON Commissioner District 3

\$54,378

Jefferson County Average Income

Source: US Census Bureau

PROFESSIONALISM & CRAFTSMANSHIP







1210 W. Sims Way, Port Townsend, WA 98368 360.385.1020 | G-LITTLE.COM

"Live for the moments you can't put into words" -Unknown



Providing Life Enrichment for Those with Alzheimer's Disease and Other Forms of Memory Loss

112 Castellano Way Port Townsend, WA 98368 (360) 344-3114 www.CaringPlaces.com



PORT TOWNSEND

POPULATION

9,551 in 2017 9,113 in 2010

GEOGRAPHY

Population per square mile: Port Townsend: 1,305.8 U.S. average is 87.4

AGE

Younger than 5: 5% Younger than 18: 15.4% 65 and older: 30.4%

RACE

White alone: 94.1% Black or African-American: 0.8% American Indian or Alaska Native: 0.4%

Asian alone: 2.7% (Race data is for the entire county)

CHARACTERISTICS

Veterans: 1.000 Foreign-born: 6.3%

HOUSING

Housing units: 5,193 Owner occupied: 61.2% Median value of home: \$298,700 Persons per household: 2.06

EDUCATION

High school graduate or higher: **97**% Bachelor's degree or higher: 51.3% U.S. bachelor's degree or higher:

HEALTH

29.8%

People with disabilities younger than 65: 10.3% U.S. average is 8.6% People without health insurance:

6.5%

INCOME AND POVERTY

Median household income: \$50,330 U.S. average is \$53,889 Persons in poverty: 13.4%

BUSINESSES

All firms, 2012: 1,815 Men-owned firms: 722 Women-owned firms: 812

Source: U.S. Census Bureau 2017 and 2010 and city-data.com. Map by OpenStreetMap.

CITY COUNCIL



Deborah Stinson Mayor Position 3



David Faber Deputy Mayor Position 7



Robert Gray Position 4



Pam Adams Position 5



Ariel Speser Position 2



Amy Howard Position 6



Michelle Sandoval Position 1

HISTORICAL POPULATION

PORT TOWNSEND

1101011		OLAHOI
CENSUS	POP.	%±
1880	917	_
1890	4,558	397.1%
1900	3,443	-24.5%
1910	4,181	21.4%
1920	2,847	-31.9%
1930	3,979	39.8%
1940	4,683	17.7%
1950	6,888	47.1%
1960	5,074	-26.3%
1970	5,241	3.3%
1980	6,067	15.8%
1990	7,001	15.4%
2000	8,334	19.0%
2010	9,113	9.3%
2017	9.551	4.8%

Source: U.S. CENSUS

61.2%

Owner Occupied Housing

Source: U.S. Census Bureau 2017

PORT TOWNSEND: EDUCATION

SCHOOL OFFICIALS



John Polm Jr. Superintendent



Connie Welch District 1



Nathanael O'hara District 3



Jennifer James-Wilson District 2



Laura Tucker District 4



Keith White District 5



2018 ENROLLMENT

Enrollment in May 2018: 1,178 For Port Townsend High School: 324 For Blue Heron Middle School: 434 For Salish Coast Elementary: 349 For OCEAN: 71

DISTRICT 50 LEADERSHIP

Annual budget for 2018-19: \$14,743,841

ABSENCES AND GRADUATION

Free and reduced-price meals in May 2018: 46.9%.

Unexcused absence rate for 2017-18: 1.49%.

Four-year graduation rate for 2017: **77%**

	2017-18 Results	
Grade Level	SBA ELA	SBA Math
3rd Grade	59.9%	58.7%
4th Grade	56.6%	57.7%
5th Grade	67.8%	57.2%
6th Grade	67.6%	48.8%
7th Grade	61.7%	34.8%
8th Grade	50.5%	35.8%
10th Grade	81.9%	45%
Grade Level	MSP Science	
5th Grade	67%	
8th Grade	53.3%	
11th Grade	67.9%	

The scores above reflect the results of what are called SBA (Smarter Balance Assessment) results for tests taken in English Language Arts (ELA) as well as Math and Science. MSP stands for measurement of student progress. The chart above shows, for example, that 81.9% of 10th graders passed the English portion of the test and 45% passed the math portion of the test. Source: Office of Superintendent of Public Instruction

Port Townsend High School Principal Carrie Ehrhardt, cehrhardt@ptschools.org Blue Heron Middle School Principal Theresa Campbell, tcampbell@ptschools.org Salish Coast Elementary Principal Lisa Condran, lcondran@ptschools.org

Four-Year Graduation Rate

Source: Office of Superintendent of Public Instruction

77%

PORT OF PORT TOWNSEND

FROM THE PORT OF PORT TOWNSEND

The Port Commission approved the 2019 operating budget in early November that spends 4.4% less than 2018 expenses and generates 5.2% more in revenues. The combination should leave the Port with operating income of \$1.156 million for the year, in keeping with the Port's goal of building an operating reserve.

THE PORT OF PORT TOWNSEND MANAGES:

- Boat Haven Marina
- Point Hudson Marina & RV Park
- Herb Beck Quilcene Marina
- Boat Haven Boatyard/Shipyard
- Jefferson County International Airport
- Union Wharf, City Dock, Event Facilities, Goods & Guest Services
- Miscellaneous Rates

PORT BUDGET

Revenues: **\$5,962,239**The Port ended 2018 with Operating Revenues surpassing 2017 revenues by \$508,731. This is a 9.3% increase

EXPENSES

\$5,117,946

Total 2018 Operating Expenses are more than 2017 by \$40,905 or 0.81%, yet below budget by **\$142,699**.

CAPITAL PROJECTS

Jefferson County Rehabilitation Project Estimate: **\$4,400,000**

Boat Haven workyard resurfacing Estimate: \$300,000

Point Hudson south jetty renovation Estimate: **\$3,000,000**

Port vehicle replacement Estimate: **\$40,000**

Boat Haven breakwater repair Estimate: **\$300,000**

Source: Port of Port Townsend

COMMISSIONERS



Stephen Tucker
District 1
Commissioner



William Putney III
District 2
Commission President



Peter Hanke
District 3
Commissioner

STAFF

Jim Pivarnik
Interim Executive Director

Eric Toews

Deputy Director

Abigail Berg
Director of Finance

Sue Nelson
Public Records Officer
and Executive Assistant

T.J. Quandt
Business Manager

Terry Khile

Hoist and Yard Manager

Chris Sparks
Maintenance Manager

MARINE TRADES 2017 IMPACT STUDY

2,243 jobs are supported by Marine Trades activity

- •1,154 direct jobs
- 676 induced jobs
- •413 indirect jobs

\$336.7 million of total economic value supported in the region

- •\$275.7 million of direct business revenue
- \$61.0 million of re-spending of direct income and local consumption

\$135.4 million total personal income/local consumption

- \$54.9 million: direct personal income, average salary
- = \$47,583 for these employees
- •\$61.0 million: re-spending/local consumpition
- •\$19.5 million: indirect income

\$12.6 million state and local taxes

- •\$6.8 million: state level
- •\$5.8 million: local and county level

\$508,731

2018 Operating Revenues increase over 2017

Source:

Port of Port Townsend

^{*}Totals may not add up exactly due to rounding

The Port Townsend & Jefferson County
Leader produces its Quarterly
Working Waterfront magazine to promote
local marine trades and businesses.

Packed with stories about work and life on the waterfront, the magazine is distributed throughout the region.

The Leader's Working Waterfront

15,000 READERS

About 7,000 copies of the Working Waterfront magazine are inserted in the Leader. The magazine also appears on the Leader website at ptleader.com

Purchase ads in all four quarterly editions.

Prices for all sizes include ad design and free color!

Ask your rep agent about discounts.

Contact your Leader marketing person today! Call or e-mail Amber, Andi, or Theresa

(360) 385-2900

akurka@ptleader.com apistay@ptleader.com teskridge@ptleader.com



98368

CHIMACUM

POPULATION

98325

1,457 in 2010 **1,848** in 2000

FAMILY

Married: **70.2%** Divorced: **10.1%**

Married with children: **22.4**% Single with children: **7.7**%

DEMOGRAPHIC

Males: **55.53**% Females: **44.48**%

RENT

Median gross rent: \$1,641

HOUSEHOLD INCOME

Chimacum: **\$54,697** United States: **\$57,652** Unemployment rate: **5.9%**

MEDIAN HOME COST

Chimacum: **\$312,800**

RACE

White alone: **88.81%**Black or African American: **0.28%**American Indian/Alaska native: **1.17%**Asian alone: **0%**

Hispanic or Latino: **4.8**% Two or more races: **4.8**%

CHIMACUM SCHOOL BUDGET

Annual budget for 2018-19: \$14,743,841

CHIMACUM SCHOOL ENROLLMENT

Total enrollment: **955**Chimacum High School: **305**Chimacum Middle School: **180**Chimacum Elementary: **197**Chimacum Primary: **199**

ABSENCES, GRADUATIONS

Free, reduced lunch 2018: **46.6%**Unexcused absences: **0.83%**Graudation rate 2017: **87.6%**

Source: Office of Superintendent of Public Instruction, citydata.com and BetterPlaces. Map by OpenStreetMap

STUDENTS MEETING STANDARD ON THE GENERAL STATE ASSESSMENT IN 2018

	2017-18 Results	
Grade Level	SBA ELA	SBA Math
3rd Grade	47.6%	53.6%
4th Grade	49.9%	47.2%
5th Grade	42.1%	32.8%
6th Grade	27.8%	16.3%
7th Grade	50.7%	27%
8th Grade	6.5%	19.6%
10th Grade	64.3%	34.1%
Grade Level	MSP Science	
5th Grade	46.8%	
8th Grade	52.1%	
11th Grade	51.1%	

\$14,743,841

2018-19 Chimacum School District Budget

Source:

Office of Superintendent of Public Instruction



Rick Thompson
Superintendent



Sarah Martin
District 1

Luanne Rogers

District 2





Mike Gould

District 3

Michael Raymond District 4



Jack Mckay
District 5

COUNTY EDUCATION ATTAINMENT % Total <Grade 9 386 1.5 Grade 9-12 906 3.5 High School 5.536 21.3 Some College 6724 25.9 Assoc. Degree 1818 7 Bach. Degree 6,145 23.7 Grad. Degree 4.461 Source: U.S. CENSUS

QUILCENE



Frank Redmon
Superintendent



Mark Apeland
District 1



Cindy Pollard

District 2



Viviann Kuehl
District 3



Paul Maha
District 4

POPULATION

596 in 2010 Change of +0.8%

EDUCATION

High school or higher: **95.1%**Bachelor's degree: **16.8%**Graduate degree: **6.7%**Unemployed: **8.2%**

MARITAL STATUS

Never married: 32.2 % Now married: 41.7% Separated: 6% Widowed: 7.9% Divorced: 12.3%

DEMOGRAPHIC

Males: **307 (51.6%)** Females: **289 (48.4%**)

HOUSEHOLD INCOME

Quilcene: **\$33,760** \$20,385 in 2000 Washington: **\$67,106**

MEDIAN HOUSE VALUE

Quilcene: **\$183,635** \$120,700 in 2000 Washington: **\$306,400**

RACE

White alone: **88.1%**American Indian/Alaska Native: **2.2%**Asian alone: **1.5%**Hispanic or Latino: **4%**Two or more races: **4%**

RENT

Median Gross rent: **\$933 (2016)**

2018 ENROLLMENT

Enrollment in May 2018: **490**For Quilcene High and Elementary schools: **220**For Crossroads Community School: **2**

For PEARL: 268

ABSENCES AND GRADUATION

Free and reduced-price meals in May 2018: **19.8%.**

Unexcused absence rate for 2017-18: **0.13%**.

Four-year graduation rate for 2017: **69.2**%

QUILCENE SCHOOL LEADERSHIP

Annual budget for 2018-19: \$8,303,179

Source: Office of Superintendent of Public Instruction, citydata.com and BetterPlaces. Maps by OpenStreetMap

STUDENTS MEETING STANDARD ON THE GENERAL STATE ASSESSMENT IN 2018

	2017-18 Results	
Grade Level	SBA ELA	SBA Math
3rd Grade	36.2%	36.2%
4th Grade	35%	15%
6th Grade	71.3%	49.9%
8th Grade	31.2%	37.4
10th Grade	70%	50%
Grade Level	MSP Science	
8th Grade	37.5%	
11th Grade	39%	

\$183,635

Median House Value

Source:

Office of Superintendent of Public Instruction

BRINNON

POPULATION

797 in 2010 Change of -0.7%

EDUCATION

High school or higher: **84.2**% Bachelor's degree: **20.9**% Graduate degree: **6.7**% Unemployed: **12.5**%

MARITAL STATUS

Never married: 19.8% Now married: 42.9% Separated: 2.7% Widowed: 11.1% Divorced: 24%

DEMOGRAPHIC

Males: **426 (53.6%)** Females: **371 (46.4%)**

HOUSEHOLD INCOME

Brinnon: **\$54,500 (2016)** *\$27,885 in 2000* Washington: **\$67,106**

MEDIAN HOUSE VALUE

Brinnon: **\$299,687 (2016)** *\$108,200 in 2000* Washington: **\$306,400**

RENT

Median gross rent: **\$774 (2016)**

RACE

White alone: **92%**Black or African American: **0.1%**American Indian/Alaska Native: **0.6%**Asian alone: **1.4%**Hispanic or Latino: **2.1%**Two or more races: **3.8%**

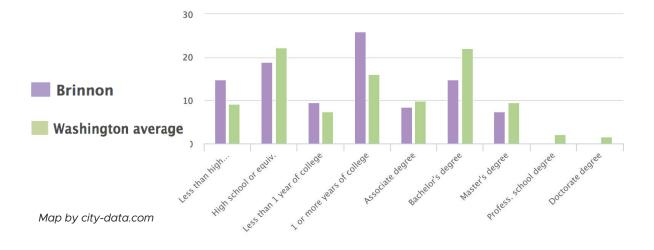
BRINNON SCHOOL DISTRICT

Enrolled May 2018: 74

ABSENCES AND GRADUATIONS

Free, reduced lunch 2018: **79.7%**Unexcused absences: **Suppressed**Graudation rate 2018: **N/A**

Educational Attainment (%) in 2016



arithon

BRINNON SCHOOL LEADERSHIP

Annual budget for 2018-19: \$1,635,404

Editor's note: There are too few students in the Brinnon School District for the state to report test results, according to the Office of Superintendent of Public Instruction.

BRINNON SCHOOL LEADERSHIP

Annual budget for 2018-19: \$1,635,404

Source: Office of Superintendent of Public Instruction and city-data.com map by OpenStreetMap.



Patricia Beathard
Superintendent

STAFF

Mary Fickett

District 1

Ron Stephens

Ron Stephens
District 2

Bill Barnet
District 4
Shirley Towne
District 5

Joseph Baisch District 3

\$774

2016 Median Gross Rent

Source:

Office of Superintendent of Public Instruction



POPULATION

3,580 in 2010

Change of +3%

EDUCATION

High school or higher: 89.7%

Bachelor's degree: 16.4%

Graduate degree: 3.5%

Unemployed: 1.3%

PORT HADLOCK

MARITAL STATUS

Never married: **25.8%** Now married: **48.7%** Separated: **0.7%** Widowed: **3.2%** Divorced: **21.6%**

DEMOGRAPHIC

Males: 1,901 **(53.1%)** Females: 1,679 **(46.9%)**

HOUSEHOLD INCOME

Port Hadlock **\$53,796** \$32,202 in 2000 Washington: **\$67,106**

MEDIAN HOUSE VALUE

Port Hadlock: **\$199,109** \$101,400 in 2000 Washington: **\$306,400**

RENT

Median Gross rent: \$866 (2016)

RACE

White alone: **86.7%**Black or African American: **0.7%**American Indian/Alaska Native: **2%**Asian alone: **1.6%**Hispanic or Latino: **3.5%**Two or more races: **5%**

Source: City-data.com. Maps by OpenStreetMap.

Port Ludlew

POPULATION

2,603 in 2010 Change of +32.2%

EDUCATION

High school or higher: **97.9%**Bachelor's degree: **43.2%**Graduate degree: **15.6%**Unemployed: **10.5%**

PORT LUDLOW

MARITAL STAUS

Never married: **9.4%** Now married: **77.2%** Separated: **1%** Widowed: **5.2%** Divorced: **7.1%**

DEMOGRAPHIC

Males: **1,328 (51%)** Females: **1,275 (49%)**

HOUSEHOLD INCOME

Port Ludlow: **\$72,073** \$56,938 in 2000 Washington: **\$67,106**

MEDIAN HOUSE VALUE

Port Ludlow: **\$371,594** \$232,900 in 2000 Washington: **\$306,400**

RENT

Median Gross rent: \$1,545 (2016)

RACE

White alone: **93.7%**Black or African American: **0.3%**American Indian/Alaska Native: **0.8%**Asian alone: **1.3%**Hispanic or Latino: **2%**

Two or more races: 1.5%

\$72,073

Average Household Income of Port Ludlow

Office of Superintendent of Public Instruction



POPULATION

844 in 2010 Change of +0.8%

EDUCATION

High school or higher: **97.4**% Bachelor's degree: **47.9**% Graduate degree: **14.6**% Unemployed: **11**%

Address: ____ Telephone: _

MARROWSTONE ISLAND

MARITAL STATUS

Never married: 18.5% Now married: 60.3% Separated: 0% Widowed: 8.7% Divorced: 12.4%

DEMOGRAPHIC

Males: **388 (46%)** Females: **456 (54%)**

HOUSEHOLD INCOME

Marrowstone Island: **\$64,303** \$38,182 in 2000 Washington: **\$67,106**

MEDIAN HOUSE VALUE

Marrowstone Island: \$487,077 \$266,100 in 2000 Washington: \$306,400

Rent

Median Gross rent: \$1,148 (2016)

RACE

White alone: **95.6%**Black or African American: **0.1%**American Indian/Alaska Native: **0.4%**Asian alone: **0.8%**Hispanic or Latino: **0.9%**Two or more races: **2.1%**

Source: city-data.com. Map by OpenStreetMap.





Medicare Solutions Made Simple!

Need a Consultation? Call our office!



Kristin Manwaring, Licensed Agent

360-385-4400

www.KristinManwaring.com

CTEA EDC offers Business Planning and Lean Thinking classes and FREE Business Consulting admin@edcteamjefferson.org 360-379-4693 www.edcteamjefferson.org

22 flavors of ice cream and sherbet, 8 flavors of non-dairy vegan Italian Ices Using locally grown berries, regionally grown nuts and all-natural flavors for over 40 years!





Auto, Home, Marine and Commercial locks sold & serviced. Safes sold, serviced & moved. Automotive keys. Appointments suggested.



NORTHWEST MARITIME CENTER

Complete Cremation Services

Provided On-Site

Pre-Need Cremation & Funeral Arrangements Presonalized Funeral & Memorial Services



Family Owned & Operated 360.385.2642 1615 Parkside Drive, Port Townsend WA 98368

Mark your calendars!



MARINE THRIFT SWAP MEET April 20, 2019 Used boat goods for sale! Located in Boat Haven, PT



SEVENTY48 May 31, 2019 Human-powered race from Tacoma to Port Townsend

CLASSIC MARINERS' REGATTA May 31- June 2, 2019 High-caliber racing and a friendly atmosphere on PT Bay



R2AK PRE-RACE RUCKUS June 2, 2019 Meet the racers, see the boats, dance! Pope Marine Park

RACE TO ALASKA RACE START June 3, 2019 Watch the racers head out to AK from the NWMC beach





42nd WOODEN BOAT FESTIVAL September 6-8, 2019 Boats, music, and food for days! Point Hudson Marina

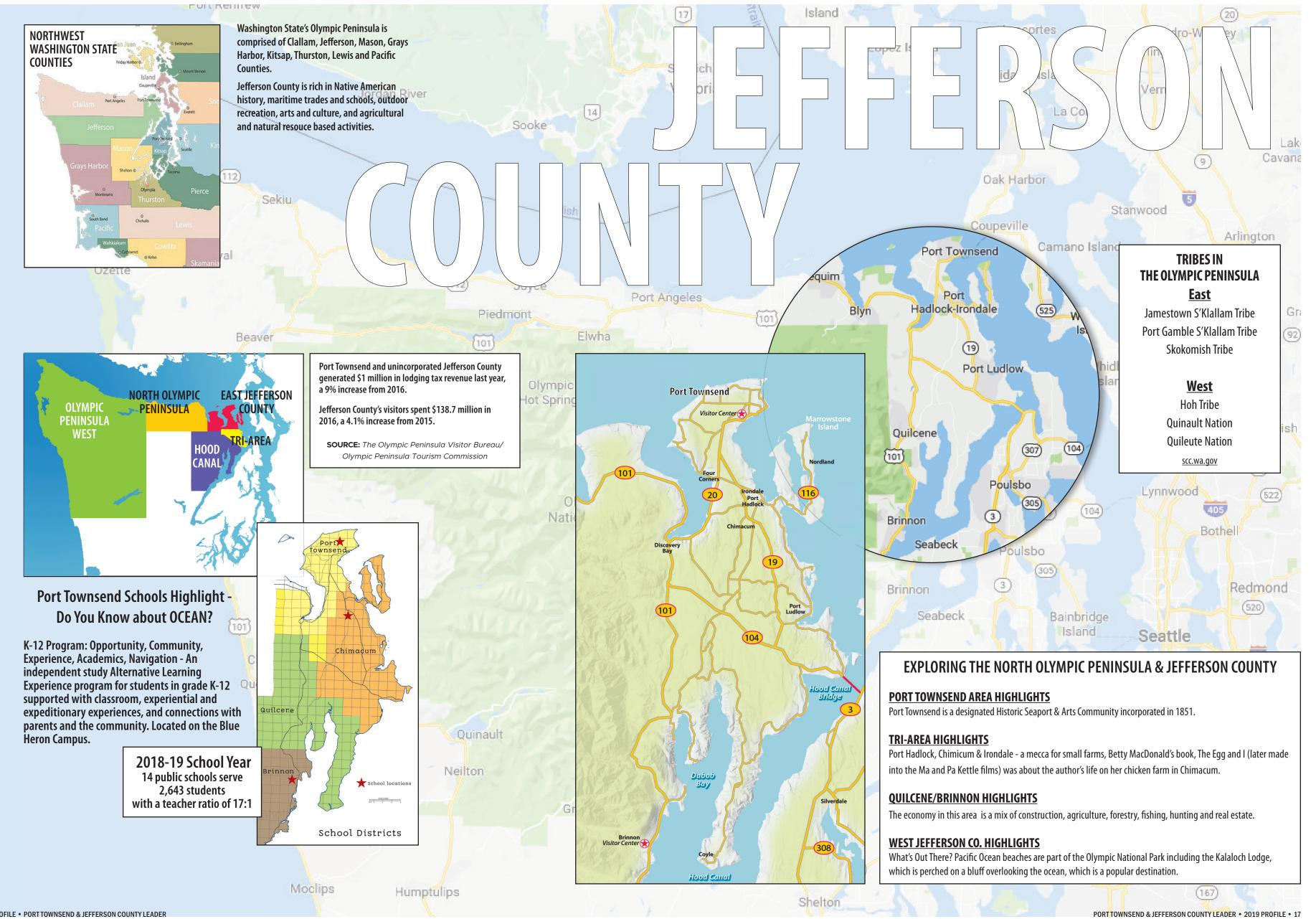
431 Water Street • Port Townsend • nwmaritime.org



- Providing transportation in Jefferson County since 1981
- Connecting service with Clallam, Mason, Kitsap and **Island Counties**
- 241 bus stops
- Ride all-day for \$1.50

Join over 250,000 annual riders and reduce your carbon footprint

jeffersontransit.com • 360-385-4777



JEFFERSON COUNTY YOUTH SURVEY



Healthy Youth Survey Fact Sheet

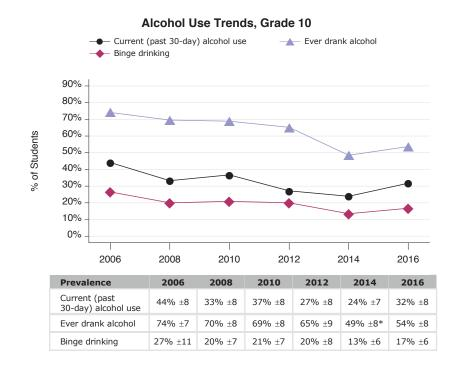
Alcohol Use for Jefferson County, page 1 of 2

Year: 2016 Grade: 10 Gender: Both Number of Students Surveyed: 148

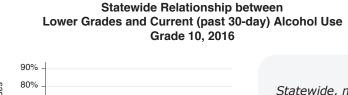
Background:

- 5,000 people under the age of 21 die each year from alcohol-related car crashes, homicides, suicides, poisoning, falls, drownings and other injuries.
- · Youth alcohol use is associated with violence, school failure, and sexual activity.
- · Research shows that heavy alcohol use during teen years can permanently damage the still-developing brain.

Current (past 30 days) Alcohol Use Compared to the State, All Grades, 2016 90 Local State 80 70 60 % of Students 50 40 30 20 10 10th 12th 6th 8th 6th 8th 10th 12th 1% ±2 12% ±5 32% ±8* 35% ±8 Local State 2% ±0 8% ±1 20% ±1 32% ±2

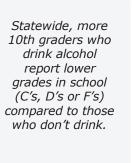


None, 66% None: no drinking in the past 30 days (66%) Experimental: 1-2 days drinking, and no binge drinking (14%) Heavy: 3-5 days drinking, and/or one binge (7%) Problem: 6+ days drinking, and/or 2+ binges (13%)



22%

Non-Drinker



Where Do Youth Get Alcohol? Grade 10, 2016

70%

60%

50%

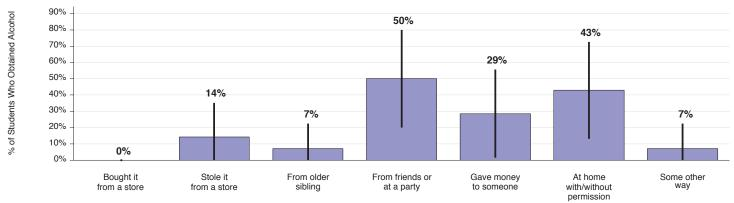
40%

30%

20% 10% 36%

Alcohol drinker

% of Students with lower



The percentages in this chart are based on all students who reported getting alcohol in the past 30 days, regardless whether they reported drinking in the past 30 days. Students could select multiple sources.

JEFFERSON COUNTY YOUTH SURVEY



Healthy Youth Survey Fact Sheet

Substance Use for Jefferson County

Year: 2016 Grade: 10 Gender: Both Number of Students Surveyed: 148

Background:

- Parents are the primary influence on their children's decision to use alcohol, tobacco, and other drugs.
- The developing brain is more vulnerable to the effects of alcohol and other drugs. Brain development continues into the mid-20s.

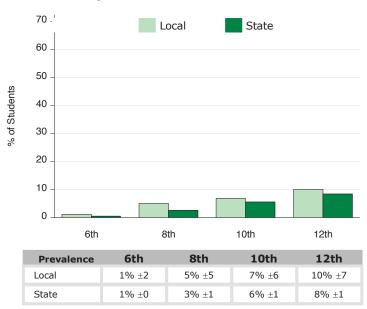
For More Information:

- Parents, schools, and communities can work together to keep youth healthy and safe. For prevention tips and to connect with a prevention coalition in your area, visit www.StartTalkingNow.org.
- For free printed guides on preventing alcohol and other drug use, visit the ADAI Clearinghouse www.adaiclearinghouse.org or call (206) 221-8325.
- For 24 hour help for mental health, substance use and problem gambling, call 1-866-789-1511 or visit www.waRecoveryHelpLine.org.

Current (past 30-day) Substance Use Grade 10, 2016 70% 60% 50% % of Students 32% 30% 40% 30% 15% 20% 20% 10% 0% Marijuana

Most youth don't use alcohol or other substances.

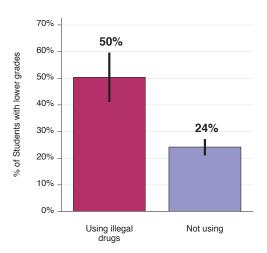
Current (past 30-day) All Other Illegal Drug Use** Compared to the State, All Grades, 2016



Current (past 30-day) Substance Use Trends, Grade 10 Alcohol Cigarettes - Marijuana - Rx Pain killers Illegal drugs 70% 60% 50% % of Students 40% 30% 20% 10% 0% 2006 2008 2010 2012 2014 2016

Prevalence	2006	2008	2010	2012	2014	2016
Cigarettes	24% ±7	14% ±6*	14% ±6	15% ±7	13% ±6	15% ±6
Alcohol	44% ±8	33% ±8	37% ±8	27% ±8	24% ±7	32% ±8
Marijuana	30% ±7	21% ±7	34% ±8*	30% ±9	32% ±8	30% ±7
Rx Pain killers to get high	19% ±7	13% ±8	8% ±4	10% ±6	5% ±4	4% ±3
All other illegal drug use**	12% ±5	6% ±4	9% ±5	13% ±6	4% ±3*	7% ±6

Statewide Relationship between Lower Grades and Current (past 30-day) All Other Illegal Drug Use** Grade 10, 2016



Statewide, more
10th graders who
use illegal drugs
(not including
alcohol, tobacco or
marijuana) report
lower grades in
school (C's, D's or
F's) compared to
those who don't
use.

**All other illegal drug use includes prescription drugs not prescribed, Rx pain killers to get high, and all other illegal drugs; but does not include alcohol, tobacco or marijuana.

Prevalence is displayed with 95% confidence intervals (as \pm or black bar I) *indicates a significant change from the previous year or a significant difference between state and local results, p<0.05

Washington HYS results generated at AskHYS.net on 03-14-2019

Missing codes: S = result suppressed due to insufficient reporting from students of schools; N/G = grade not available; N/S = question was not surveyed this year; N/A = question was not asked of this grade.

THANK YOU FOR YOUR ONGOING SUPPORT OF THE CHAMBER AND OUR COMMUNITY

President's Circle

Extreme Visionary







Visionaries































free

donation

Pic<mark>kups</mark>

Peninsula









Jefferson County Chamber 2409 Jefferson Street Port Townsend, WA 98368 director@jeffcountychamber.org www.ieffcountvchamber.org 360.385.7869

great stuff.







great cause.



🖮 Habitat for Humanity°

Port Townsend • Quilcene • Online • www.habitatejc.org/shop • 360.385.9653

every purchase helps a local family build a better life

PORT TOWNSEND & JEFFERSON COUNTY LEADER • 2019 PROFILE • 20

BOOKS READ IN 2018

Jefferson County Library

Top 10 Books Checked Out

- 1. The Great Alone, by Kristin Hannah 2. The Disappeared, by C.J. Box
- 3. A Higher Loyalty: Truth, Lies and Leadership, by James Comey
- 4. Two Kinds of Truth, by Michael
- 5. End Game, by David Baldacci 6. A Gentleman in Moscow, by Amor
- 7. Deep Freeze, by John Sandford 8. Duel to the Death: An Ali Reynolds Novel, by Judith Jance
- 9. Dark in Death, by J.D. Robb 10. The President Is Missing: A Novel, by Bill Clinton

Top 10 Young Adult Books

- 1. Turtles All the Way Down, by John Green
- 2. Desu Noto = Death Note, by Tsugumi Oba
- 3. The Hate U Give, by Angie Thomas 4. Amulet Book 1: The Stonekeeper, by Kazu Kibushi
- 5. The Book of Dust, by Philip Pullman 6. Bleach Vol. 1: Strawberry and the Soul Reapers, by Tite Kubo
- 7. The Hunger Games Book 1, by Suzanne Collins
- 8. Catching Fire: The Hunger Games Book 2, by Suzanne Collins
- 9. The Lightning Thief: Percy Jackson and the Olympians Book 1, by Rick
- 10. Mockingjay: The Hunger Games Book 3, by Suzanne Collins

Top 10 Children's Books

- 1. Minecraft Construction Handbook: Updated Edition, by Matthew Needler
- 2. Where the Wild Things Are, by Maurice Sendak
- 3. Minecraft Essential Handbook: Updated Edition, by Stephanie Milton 4. The LEGO Book,
- by Daniel Lipkowitz
- 5. Oh, the Thinks You Can Think! by
- 6. Minecraft Redstone Handbook: Updated Edition, by Nick Farwell
- 7. Garfield Beefs Up, by Jim Davis
- 8. The Tenth Garfield Anniversary, by Jim Davis
- 9. Minecraft Combat Handbook: Updated Edition, by Stephanie Milton 10. In the Night Kitchen, by Maurice Sendak

Top 10 Books Checked Out

Port Townsend Public Library


- 1. A Gentleman in Moscow, by Amor Towles
- 2. The End of Alzheimer's: The First Program to Prevent and Reverse Cognitive Decline, by Dale Bredesen 3. The Hidden Life of Trees,
- By Peter Wohlleben
- 4. Little Fires Everywhere, by Celeste Ng 5. Lab Girl, by Hope Jahren
- 6. The Night Child: A Novel,
- by Anna Quinn 7. Less: A Novel, by Andrew Sean Greer 8. City of Dreams: A Guide to Port
- Townsend, by Robin Biffle 9. Asymmetry, by Lisa Halliday 10. A Higher Loyalty: Truth, Lies and Leadership, by James Comey

Top 10 Young Adult Books

- 1. +Anima, by Natsumi Mukai
- 2. Yotsuba & I, by Kiyohiko Azuma
- 3. Hana-Kimi: For You in Full Blossom, by Hisaya Nakajo
- 4. Vampire Knight, by Matsuri Hino
- 5. Library Wars: Love & War, by Kiiro Yumi
- 6. Food Wars! Shokugeki No Soma, by Yuto Tsukuda
- 7. Desu Noto = Death Note, by Tsugumi Oba
- 8. Nausicaa of the Valley of the Wind, by Hayao Miyazaki
- 9. Scott Pilgrim,
- by Bryan Lee O'Malley
- 10. The Ancient Magus' Bride, by Kore Yamazaki

Top 10 Children's Books

- 1. Chi's Sweet Home, by Kanata Konami 2. We Are in a Book! by Mo Willems
- 3. Should I Share My Ice Cream? by Mo Willems
- 4. I Am Invited to a Party! by Mo Willems
- 5. I Really Like Slop! by Mo Willems 6. Are You Ready to Play Outside? by
- 7. Don't Let the Pigeon Stay Up Late! by Mo Willems
- 8. Let's Go For a Drive! by Mo Willems 9. The Pigeon Needs a Bath! by Mo Willems
- 10. I'm a Frog! by Mo Willems



ON THE SCREEN

2018 Top 10 movies locally

- 1. The Shape of Water (released in 2017)
- 2. RBG
- 3. Black Panther
- 4. A Star Is Born
- 5. The Darkest Hour (released in 2017)
- 6. Mary Poppins Returns
- 7. Incredibles 2
- 8. Won't You Be My Neighbor?
- 9. Free Solo
- 10. BlacKkKlansman

(Source: Rose Theatre. The Leader did not receive a list from the Uptown Theatre for publication.)



Top 10 DVDs: Jefferson Co. Library


- 1. The Arrival
- 2. Brad's Status
- 3. Jumanji: Welcome to the Jungle
- 4. Lady Bird
- 5. Three Billboards Outside Ebbing,
- Missouri
- 6. Blade Runner
- 7. Lion
- 8. I, Tonya
- 9. Pirates of the Caribbean: Dead Men Tell No Tales

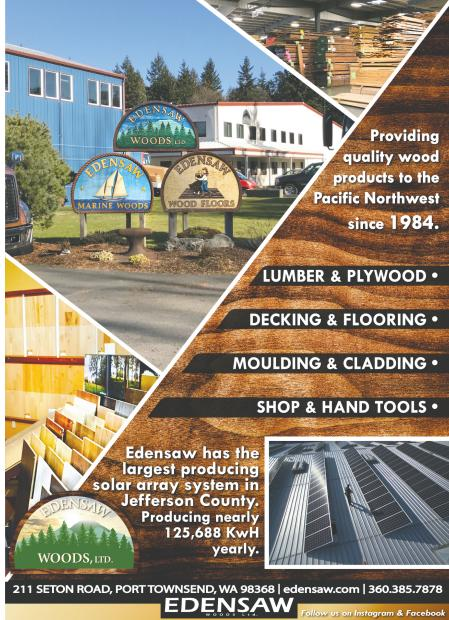
10. Coco



Port Townsend Public Library

- 1. Agatha Christie's Poirot: The Definitive Collection
- 2. The Arrival
- 3. Manchester by the Sea
- 4. Wonder Woman
- 5. A Dog's Purpose
- 6. The Grand Budapest Hotel
- 7. Captain Fantastic
- 8. The Mountain Between Us
- 9. Moonlight
- 10. Home Again

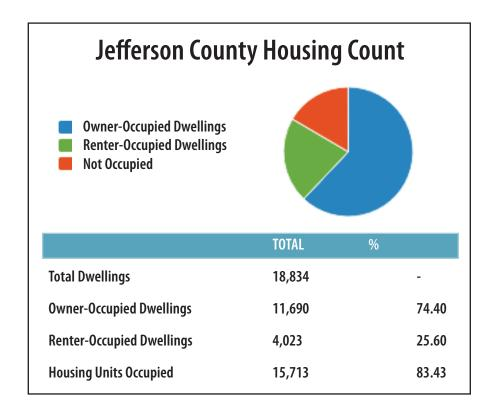






HOUSING

The fall of 2018 proved to be sluggish in regard to the number of homes available for sale; in fact, total housing inventory was down 7.5% in November 2018 in Jefferson County compared to the same time the year before, according to Northwest Multiple Listing Service statistics.



REAL ESTATE & HOUSING

LIFE, DEATH

BIRTHS AT JEFFERSON HEALTHCARE

115

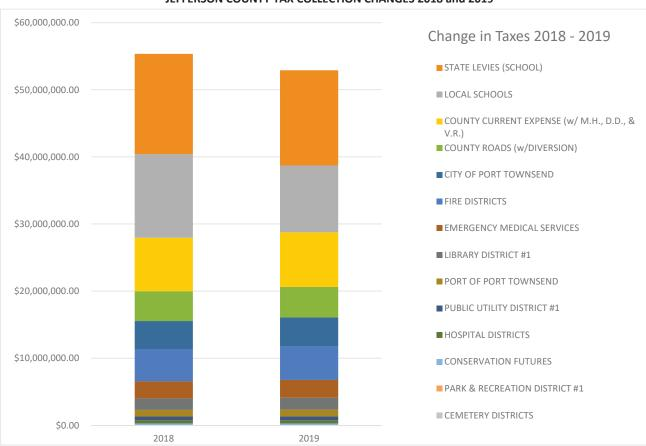
DEATHS AT JEFFERSON HEALTHCARE

80

AGRICULTURE

Item	Jefferson	Item	Jefferson
Farms	221 15,556 70 33	Hired farm labor	63 262 2,802 19 19
Estimated market value of land and buildings: Average per farmdollars	643,060	2 workersfarms workers	9 18
Average per acredollars	9,136	3 or 4 workers	16 59 15
Estimated market value of all machinery and equipment \$1,000 Average per farm dollars	8,155 36,901	10 workers or morefarms workers	87 4 79
Farms by size: 1 to 9 acres	51 92	Workers by days worked: 150 days or morefarms workers Farms with-	33 95
50 to 179 acres	50 26 2	1 worker	10 10 8 16
Total croplandfarms acres	147 4,173	3 or 4 workersfarms 5 to 9 workersfarms	10 35 4
Harvested croplandfarms acres	122 2,903	workers 10 workers or morefarms workers	(D) 1 (D)

JEFFERSON COUNTY TAX COLLECTION CHANGES 2018 and 2019





2018 Assessed Property Value

Year: Taxable value 2018: \$5,553,846,929 2017: \$5,111,357,748 2016: \$4,851,434,878 2015: \$4,639,591,919 2014: \$4,587,247,864 2013: \$4,418,216,296 2012: \$4,648,734,415 Source: Jefferson County Assessor

	2018		2019		
TAXING DISTRICT	Amount	% Total	Amount	% Total	% Change
STATE LEVIES (SCHOOL)	\$14,939,457.00	26.99%	\$14,172,397.00	26.79%	94.87%
LOCAL SCHOOLS	\$12,451,852.76	22.50%	\$9,973,533.73	18.85%	80.10%
COUNTY CURRENT EXPENSE (w/ M.H., D.D., & V.R.)	\$7,963,083.06	14.39%	\$8,127,481.28	15.36%	102.06%
COUNTY ROADS (w/DIVERSION)	\$4,443,758.22	8.03%	\$4,538,747.91	8.58%	102.14%
CITY OF PORT TOWNSEND	\$4,228,879.40	7.64%	\$4,307,691.05	8.14%	101.86%
FIRE DISTRICTS	\$4,762,485.07	8.61%	\$5,000,002.24	9.45%	104.99%
EMERGENCY MEDICAL SERVICES	\$2,528,245.15	4.57%	\$2,672,764.19	5.05%	105.72%
LIBRARY DISTRICT #1	\$1,719,254.52	3.11%	\$1,755,983.69	3.32%	102.14%
PORT OF PORT TOWNSEND	\$983,243.52	1.78%	\$1,003,545.32	1.90%	102.06%
PUBLIC UTILITY DISTRICT #1	\$550,530.79	0.99%	\$557,214.02	1.05%	101.21%
HOSPITAL DISTRICTS	\$484,670.66	0.88%	\$494,207.19	0.93%	101.97%
CONSERVATION FUTURES	\$238,769.97	0.43%	\$243,708.58	0.46%	102.07%
PARK & RECREATION DISTRICT #1	\$24,100.00	0.04%	\$25,930.34	0.05%	107.59%
CEMETERY DISTRICTS	\$23,351.65	0.04%	\$23,574.30	0.04%	100.95%
Total:	\$55,341,681.77	100.00%	\$52,896,780.84	100.00%	

State levies include legislated 1 yr only drop of .30/1000 after 2018 increase (delayed offset w/2019 local schools drop) Local Schools Operating Levies held to \$2500/pupil lid

FD3, EMS 1 & 3 and Park Dist 1 are using banked capacity

FD9 has a 3% levy limit + new construction

Other regular levies can get 1% + new construction (1%+/-) = 2%+/-

Construction
Year: Assessed value

Value of New

Year: Assessed value 2018: \$61,873,600 2017: \$60,400,000 2016: \$40,589,048 2015: \$27,881,844 2014: \$28,445,199 2013: \$24,650,424 2012: \$26,874,430

Source: Jefferson County Assessor

\$5,553,846,929

Source: Jefferson County Assessor's Office

The total value of assessed property.

Source:

Jefferson County Assessor's Office

TRANSPORTATION

2018 HOOD CANAL BRIDGE CLOSURES

Total closures: 417
Marine openings: 296
Maintenance openings: 14
Contactor openings: 106
(for bridge construction)
Storm events: 1



AVERAGE DAILY VEHICLE TRAFFIC COUNT

Highway	Location	Units
SR 104	Hood Canal Bridge	18,000
SR 104	Beaver Valley Road (SR 19)	9,600
Hwy 101	Clallam/Jefferson line	13,000
Hwy 101	Discovery Bay	13,000
Hwy 101	Quilcene River Bridge	3,100
Hwy 101	Duckabush Road	2,600
Hwy 101	Mason/Jefferson county line	2,200
Hwy 101	Kalaloch Campground	1,100
Hwy 101	Upper Hoh Road	1,500
SR 19	Chimacum, Center Road	7,200
SR 19	SR 116 in Port Hadlock	13,000
SR 20	before SR 19 intersection	5,200
SR 20	after SR 19 intersection	18,000
SR 20	Port Townsend City Limits	17,000
SR 20	Water Street (downtown)	7,800
SR 20	Keystone Ferry landing	1,000
SR 116	Oak Bay Road wye	5,400
SR 116	Portage Canal Bridge	2,700
SR 116	Garden Club Road	1,700
SR 116	Fort Flagler State Park gate	350

Source: Washington State Department of Transportation 2017 Traffic Report, based on daily average of actual traffic counts.

TRANSPORTATION RESOURCES

WSDOT Public Transportation Office (wsdot.com) – Links to public transit systems statewide

Kitsap Transit (kitsaptransit.org) – Makes connections with Jefferson County to Silverdale, Bainbride Island and Kingston

Kitsap Airporter (kitsapairporter.com) – Provides scheduled, safe, and dependable ground transportation to and from Seattle-Tacoma International Airport

Clallam Transit (clallamtranist.com) – Makes connections from Jefferson County to Port Angeles, Forks, and Victoria Ferries

Grays Harbor Transit (ghtransit.com) – Makes connections from West Jefferson and Clallam Counties to Aberdeen, Hoquim and Olympia

Mason Transit (masontransit.org) – Makes connections from Jefferson County to Shelton, Olympia and points south

Island Transit (islandtransit.org) – Tour Whidbey Island by bus and make connections to Snohomish County by ferry

King County Metro Transit (kingcounty.gov) – Everything you need to know about getting around Seattle by bus

Community Transit (comtrans.org) – Public Transportation in Snohomish County, including Edmonds, Mukilteo and Everett

Washington State Ferries (wsdot.com/Ferries) – Ferry information for Port Townsend, Bainbridge Island, Bremerton, Kingston and beyond

Victoria Ferry/Victoria Express (cohoferry.com) – Black Ball Transport, Coho Ferry & Victoria Express

Olympic Bus Lines (olympicbuslines.com) – Daily bus service to Port Angeles, Sequim, Seattle, Sea-Tac and points on the Olympic Peninsula

Rocket Transportation (gorocketman.com) – Door to Door airport shuttle from the Olympic Peninsula

Greyhound Bus - (greyhound.com) - Stop is at the 4 Corners Park and Ride, Port Townsend



WASHINGTON STATE FERRIES 2018 RIDERSHIP REPORT

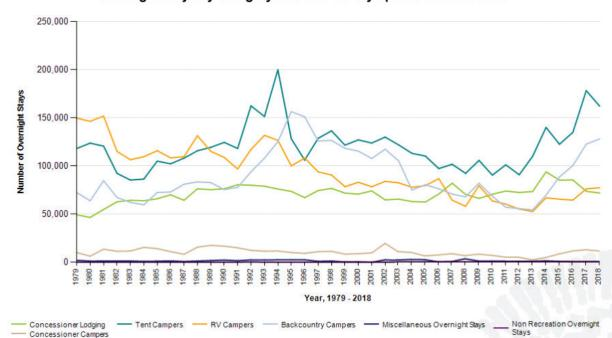
	iotai	venicles	Passengers	Walk-Ons	
PT-Coupeville	838,739	339,542	459,287*	124,486	
% change from	4	3.5	4.1	3	
% of total ridershi	ip 3.4	3.8	3.3	1.7	

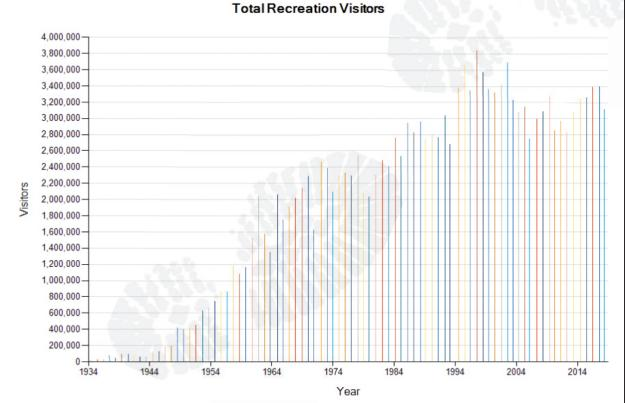
Vehicles Passengers Walk one

Source: Washington State Department of Transportation January 2018 Washington State Ferries report

OUTDOOR RECREATION & TRAILS

Overnight Stays by Category and Year for Olympic NP: 1979 to 2018





Source: www.nps.gov/aboutus/visitation-numbers.htm

National Parks with the Most Visits

1 Great Smoky Mountains NP	11,421,200
2 Grand Canyon NP	6,380,495
3 Rocky Mountain NP	4,590,493
4 Zion NP	4,320,033
5 Yellowstone NP	4,115,000
6 Yosemite	4,009,436
7 Acadia NP	3,537,575
8 Grand Teton NP	3,491,151
9 Olympic NP	3,104,455
10 Glacier NP	2,965,309
60 of the 418 narks in the National Park Sv	ctem

60 of the 418 parks in the National Park System have National Park status (2018 count

www.nps.gov/aboutus/visitation-numbers.htm

PARKS & TRAILS CONTACTS

Jefferson Co. Parks and Recreation 360-385-9160, www.countyrec.com

Olympic National Parks, Visitor Center 3002 Mount Angeles Rd Port Angeles (360) 565-3130 (TTY) 1-800-833-6388 Road & Weather Hotline (360) 565-3131

WA State DNR, OLYMPIC REGION olympic.region@dnr.wa.gov 360-374-2800

visitjeffersoncountywa.com

From the Olympic National Park trails... including the upper ridges, mountain peaks, rivers and ocean beaches... to the exciting vistas and diversity of the Olympic Discovery Trail and the myriad of town and county trails, it is possible to sit

quietly, wander purposefully to melt away worries or join others to enjoy and care for area trails.



Port Townsend Walking Map



Walking is one of the best ways to get around and enjoy Port Townsend. This map was developed to assist both residents and visitors alike in discovering the many trails, shortcuts, sidewalks and quiet streets that exist in the town. Port Townsend

was platted in the late 1800s and these right-of-ways provide the opportunity for the city's existing trail network. The routes shown on this map are all within those city right-of-ways, easements or on public property. The suggested walking tours below showcase the wealth of places where

The suggested walking tours below showcase the wealth of places where pedestrians can enjoy the beauty of our town. Whether walking to the store, school, park, a friend's house, or just getting out in the fresh air, we hope this map will guide you to the most pleasant and pedestrian-friendly routes.

Port Townsend's Non-Motorized Transportation Advisory Board

SAFETY NOTES—Please observe the following safety precautions:

Not all trails are regularly maintained.
Off-street trails can be slippery when wet and may have loose soil.
Some trails are steep with switchbacks.
Walk against traffic on roads with no sidewalks.
Be visible, wear bright colored clothing.
Stablish eye contact with drivers.
Watch for turning vehicles.
Look left, right and left again before crossing.

Suggested Walking Tours

Historic Downtown and Uptown (1.5 miles)

Highlights: Pope Marine Park, viewpoint at end of Clay Street, Victorian homes, Uptown business district, Carnegie Library, Post Office (originally built to be the Federal Customs House), views of Port Townsend Bay, Haller Fountain, downtown shopping district.

Terrain: Mostly continuous sidewalks, lacking curb cuts in many places; uphill from Downtow to Uptown.

Morgan Hill and Historic Homes (2.1 miles)

rigninghts: Galatea statue of Haller Fountain, uptown Dusiness district, Victorian nomes, Sathe Park, sweeping water views, downtown shopping district.

Terrain: Stairs, steep hills, streets with and without sidewalks. Significant climb to reach top of **Means Halling*.

Beach Walk and Fort Worden (2.4 miles

ights: Chetzemoka Park, views of Mount Baker and northern Cascades, Fort Worden State Park,

Terrain: Rock and sand beaches (may not be passable at high tide), stairs, narrow steep dirt paths

North Beach and Chinese Gardens (3.9 miles)

Highlights: Chinese Gardens, wooded trails of Fort Worden, two historic cemeteries, Jefferson County Fairgrounds, views of San Juan Islands and Vancouver Island.

lerrain: Dirt paths (some wide and some narrow), streets without sidewaiks, gravei roads fairly level.

Cappy's Trails (3.2 miles)

ith Winona Wetlands), acres of quiet forest.

All Terrain and Western Port Townsend Loop (7.3 miles)

Highlights: Larry Scott Memorial Trail, lesser known trails of Western Port Townsend, 35thStreet Park, Port Townsend Golf Course, Kah Tai Lagoon Park.

Terrain: Multiuse trail, steep dirt trails, unpaved roads (can be muddy in winter), streets with an

ADA Accessible Routes

Add these accessible extensions to an uptown or downtown loc Terrain: Flat or gentle grade except for F Street hill climb.

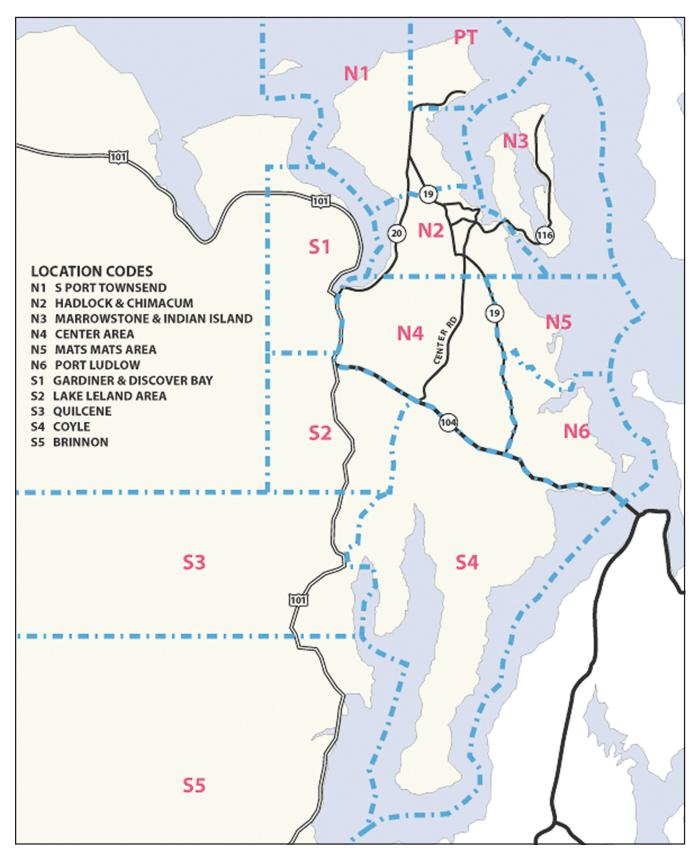


SHERIFF'S STATISTICS

INCIDENT COUNT 2017

911 Hangup88
Abandonded vehicle85
Abandonded venicle
Aircraft collision6
Animal abuse47
Animal bite29
Animal noise28
Animal injured51
Animal other127
Animal stray175
Animal vicious47
Area check33
A
Assault report90
Assist265
Assist Other Agency296
Boating complaint7
Burglary134
Call Out7
Civil process served385
Deputy contact req527
Civil process attempt448
Custody dispute24
Custody dispute24
Death investigation31
Disorderly conduct37
Disturbance61
Disabled vehicle115
Domestic general104
Domestic general104
Drug investigation55
DUI83
Domestic violence110
Domestic violence prop. damage23
Field interview562
Fire commercial20
Fireworks40
Follow up on prior cases1,135
Foot Patrol15
T
Forgery2
Fraud113
Harrassment123
Hazmat Investigation20
Informational report122
illioilliatioilai report122
Littering34
Marine incident27
Marine incident
Marine incident27 Minor in possession10
Marine incident
Marine incident
Marine incident 27 Minor in possession 10 Missing person 40 Property damage complaint 121 Motor Vehicle Theft 34
Marine incident
Marine incident
Marine İncident 27 Minor in possession 10 Missing person 40 Property damage complaint 121 Motor Vehicle Theft 34 Noise complaint 129 Parking complaint 21
Marine İncident 27 Minor in possession 10 Missing person 40 Property damage complaint 121 Motor Vehicle Theft 34 Noise complaint 129 Parking complaint 21 Patrol request 227
Marine incident 27 Minor in possession 10 Missing person 40 Property damage complaint 121 Motor Vehicle Theft 34 Noise complaint 129 Parking complaint 21 Patrol request 227 Property dispute 130
Marine incident 27 Minor in possession 10 Missing person 40 Property damage complaint 121 Motor Vehicle Theft 34 Noise complaint 129 Parking complaint 21 Patrol request 227 Property dispute 130 Prowler 25
Marine İncident 27 Minor in possession 10 Missing person 40 Property damage complaint 121 Motor Vehicle Theft 34 Noise complaint 129 Parking complaint 21 Patrol request 227 Property dispute 130 Prowler 25 Possession stolen property 1
Marine İncident 27 Minor in possession 10 Missing person 40 Property damage complaint 121 Motor Vehicle Theft 34 Noise complaint 129 Parking complaint 21 Patrol request 227 Property dispute 130 Prowler 25 Possession stolen property 1 Runaway juvenile 23
Marine İncident 27 Minor in possession 10 Missing person 40 Property damage complaint 121 Motor Vehicle Theft 34 Noise complaint 129 Parking complaint 21 Patrol request 227 Property dispute 130 Prowler 25 Possession stolen property 1 Runaway juvenile 23
Marine İncident 27 Minor in possession 10 Missing person 40 Property damage complaint 121 Motor Vehicle Theft 34 Noise complaint 129 Parking complaint 21 Patrol request 227 Property dispute 130 Prowler 25 Possession stolen property 1 Runaway juvenile 23 Recovery stolen prop 11
Marine incident 27 Minor in possession 10 Missing person 40 Property damage complaint 121 Motor Vehicle Theft 34 Noise complaint 129 Parking complaint 21 Patrol request 227 Property dispute 130 Prowler 25 Possession stolen property 1 Runaway juvenile 23 Recovery stolen prop 11 Repossession 1
Marine İncident 27 Minor in possession 10 Missing person 40 Property damage complaint 121 Motor Vehicle Theft 34 Noise complaint 129 Parking complaint 21 Patrol request 227 Property dispute 130 Prowler 25 Possession stolen property 1 Runaway juvenile 23 Recovery stolen prop 11 Repossession 1 Robbery 2
Marine incident 27 Minor in possession 10 Missing person 40 Property damage complaint 121 Motor Vehicle Theft 34 Noise complaint 129 Parking complaint 21 Patrol request 227 Property dispute 130 Prowler 25 Possession stolen property 1 Runaway juvenile 23 Recovery stolen prop 11 Repossession 1 Robbery 2 Search and rescue 20
Marine incident 27 Minor in possession 10 Missing person 40 Property damage complaint 121 Motor Vehicle Theft 34 Noise complaint 129 Parking complaint 21 Patrol request 227 Property dispute 130 Prowler 25 Possession stolen property 1 Runaway juvenile 23 Recovery stolen prop 11 Repossession 1 Robbery 2 Search and rescue 20 School foot patrol 22
Marine incident 27 Minor in possession 10 Missing person 40 Property damage complaint 121 Motor Vehicle Theft 34 Noise complaint 129 Parking complaint 21 Patrol request 227 Property dispute 130 Prowler 25 Possession stolen property 1 Runaway juvenile 23 Recovery stolen prop 11 Repossession 1 Robbery 2 Search and rescue 20 School foot patrol 22
Marine incident 27 Minor in possession 10 Missing person 40 Property damage complaint 121 Motor Vehicle Theft 34 Noise complaint 129 Parking complaint 21 Patrol request 227 Property dispute 130 Prowler 25 Possession stolen property 1 Runaway juvenile 23 Recovery stolen prop 11 Repossession 1 Robbery 2 Search and rescue 20 School foot patrol 22 Gunshot complaint 136
Marine incident 27 Minor in possession 10 Missing person 40 Property damage complaint 121 Motor Vehicle Theft 34 Noise complaint 129 Parking complaint 21 Patrol request 227 Property dispute 130 Prowler 25 Possession stolen property 1 Runaway juvenile 23 Recovery stolen prop 11 Repossession 1 Robbery 2 Search and rescue 20 School foot patrol 22 Gunshot complaint 136 Smoke Investigation 6
Marine incident 27 Minor in possession 10 Missing person 40 Property damage complaint 121 Motor Vehicle Theft 34 Noise complaint 129 Parking complaint 21 Patrol request 227 Property dispute 130 Prowler 25 Possession stolen property 1 Runaway juvenile 23 Recovery stolen prop 11 Repossession 1 Robbery 2 Search and rescue 20 School foot patrol 22 Gunshot complaint 136 Smoke Investigation 6 Sex offense 69
Marine incident 27 Minor in possession 10 Missing person 40 Property damage complaint 121 Motor Vehicle Theft 34 Noise complaint 129 Parking complaint 21 Patrol request 227 Property dispute 130 Prowler 25 Possession stolen property 1 Runaway juvenile 23 Recovery stolen prop 11 Repossession 1 Robbery 2 Search and rescue 20 School foot patrol 22 Gunshot complaint 136 Smoke Investigation 6 Sex offense 69 Sex offender registry 3
Marine incident 27 Minor in possession 10 Missing person 40 Property damage complaint 121 Motor Vehicle Theft 34 Noise complaint 129 Parking complaint 21 Patrol request 227 Property dispute 130 Prowler 25 Possession stolen property 1 Runaway juvenile 23 Recovery stolen prop 11 Repossession 1 Robbery 2 Search and rescue 20 School foot patrol 22 Gunshot complaint 136 Smoke Investigation 6 Sex offense 69 Sex offender registry 3 Suicidal person 71
Marine incident 27 Minor in possession 10 Missing person 40 Property damage complaint 121 Motor Vehicle Theft 34 Noise complaint 129 Parking complaint 21 Patrol request 227 Property dispute 130 Prowler 25 Possession stolen property 1 Runaway juvenile 23 Recovery stolen prop 11 Repossession 1 Robbery 2 Search and rescue 20 School foot patrol 22 Gunshot complaint 136 Smoke Investigation 6 Sex offense 69 Sex offender registry 3 Suicidal person 71 Suspicious circumstances 526
Marine incident 27 Minor in possession 10 Missing person 40 Property damage complaint 121 Motor Vehicle Theft 34 Noise complaint 129 Parking complaint 21 Patrol request 227 Property dispute 130 Prowler 25 Possession stolen property 1 Runaway juvenile 23 Recovery stolen prop 11 Repossession 1 Robbery 2 Search and rescue 20 School foot patrol 22 Gunshot complaint 136 Smoke Investigation 6 Sex offense 69 Sex offender registry 3 Suicidal person 71 Suspicious circumstances 526
Marine incident 27 Minor in possession 10 Missing person 40 Property damage complaint 121 Motor Vehicle Theft 34 Noise complaint 129 Parking complaint 21 Patrol request 227 Property dispute 130 Prowler 25 Possession stolen property 1 Runaway juvenile 23 Recovery stolen prop 11 Repossession 1 Robbery 2 Search and rescue 20 School foot patrol 22 Gunshot complaint 136 Smoke Investigation 6 Sex offense 69 Sex offender registry 3 Suicidal person 71 Suspicious circumstances 526 Traffic collision 333
Marine incident 27 Minor in possession 10 Missing person 40 Property damage complaint 121 Motor Vehicle Theft 34 Noise complaint 129 Parking complaint 21 Patrol request 227 Property dispute 130 Prowler 25 Possession stolen property 1 Runaway juvenile 23 Recovery stolen prop 11 Repossession 1 Robbery 2 Search and rescue 20 School foot patrol 22 Gunshot complaint 136 Smoke Investigation 6 Sex offense 69 Sex offender registry 3 Suicidal person 71 Suspicious circumstances 526 Traffic collision 333 Traffic collision multi veh 33
Marine incident 27 Minor in possession 10 Missing person 40 Property damage complaint 121 Motor Vehicle Theft 34 Noise complaint 129 Parking complaint 21 Patrol request 227 Property dispute 130 Prowler 25 Possession stolen property 1 Runaway juvenile 23 Recovery stolen prop 11 Repossession 1 Robbery 2 Search and rescue 20 School foot patrol 22 Gunshot complaint 136 Smoke Investigation 6 Sex offense 69 Sex offender registry 3 Suicidal person 71 Suspicious circumstances 526 Traffic collision 333 Traffic collision multi veh 33 Theft complaint 318
Marine incident 27 Minor in possession 10 Missing person 40 Property damage complaint 121 Motor Vehicle Theft 34 Noise complaint 129 Parking complaint 21 Patrol request 227 Property dispute 130 Prowler 25 Possession stolen property 1 Runaway juvenile 23 Recovery stolen prop 11 Repossession 1 Robbery 2 Search and rescue 20 School foot patrol 22 Gunshot complaint 136 Smoke Investigation 6 Sex offense 69 Sex offender registry 3 Suicidal person 71 Suspicious circumstances 526 Traffic collision 333 Traffic collision multi veh 33 Theft complaint 318 Traffic complaint 405
Marine incident 27 Minor in possession 10 Missing person 40 Property damage complaint 121 Motor Vehicle Theft 34 Noise complaint 129 Parking complaint 21 Patrol request 227 Property dispute 130 Prowler 25 Possession stolen property 1 Runaway juvenile 23 Recovery stolen prop 11 Repossession 1 Robbery 2 Search and rescue 20 School foot patrol 22 Gunshot complaint 136 Smoke Investigation 6 Sex offense 69 Sex offender registry 3 Suicidal person 71 Suspicious circumstances 526 Traffic collision 333 Traffic collision multi veh 33 Theft complaint 318 Traffic complaint 405 Jail transport
Marine incident 27 Minor in possession 10 Missing person 40 Property damage complaint 121 Motor Vehicle Theft 34 Noise complaint 129 Parking complaint 21 Patrol request 227 Property dispute 130 Prowler 25 Possession stolen property 1 Runaway juvenile 23 Recovery stolen prop 11 Repossession 1 Robbery 2 Search and rescue 20 School foot patrol 22 Gunshot complaint 136 Smoke Investigation 6 Sex offense 69 Sex offender registry 3 Suicidal person 71 Suspicious circumstances 526 Traffic collision 333 Traffic complaint 318 Trespassing 340 Trespassing 145
Marine incident 27 Minor in possession 10 Missing person 40 Property damage complaint 121 Motor Vehicle Theft 34 Noise complaint 129 Parking complaint 21 Patrol request 227 Property dispute 130 Prowler 25 Possession stolen property 1 Runaway juvenile 23 Recovery stolen prop 11 Repossession 1 Robbery 2 Search and rescue 20 School foot patrol 22 Gunshot complaint 136 Smoke Investigation 6 Sex offense 69 Sex offender registry 3 Suicidal person 71 Suspicious circumstances 526 Traffic collision 333 Traffic complaint 318 Trespassing 340 Trespassing 145
Marine incident 27 Minor in possession 10 Missing person 40 Property damage complaint 121 Motor Vehicle Theft 34 Noise complaint 129 Parking complaint 21 Patrol request 227 Property dispute 130 Prowler 25 Possession stolen property 1 Runaway juvenile 23 Recovery stolen prop 11 Repossession 1 Robbery 2 Search and rescue 20 School foot patrol 22 Gunshot complaint 136 Smoke Investigation 6 Sex offense 69 Sex offender registry 3 Suicidal person 71 Suspicious circumstances 526 Traffic collision multi veh 33 Treffic complaint 318 Traffic complaint 340 Trespassing 145 Traffic stops
Marine incident 27 Minor in possession 10 Missing person 40 Property damage complaint 121 Motor Vehicle Theft 34 Noise complaint 129 Parking complaint 21 Patrol request 227 Property dispute 130 Prowler 25 Possession stolen property 1 Runaway juvenile 23 Recovery stolen prop 11 Repossession 1 Robbery 2 Search and rescue 20 School foot patrol 22 Gunshot complaint 136 Smoke Investigation 6 Sex offense 69 Sex offender registry 3 Suicidal person 71 Suspicious circumstances 526 Traffic collision multi veh 33 Treffic complaint 318 Treffic complaint 340 Trespassing 145 Traffic stops
Marine incident 27 Minor in possession 10 Missing person 40 Property damage complaint 121 Motor Vehicle Theft 34 Noise complaint 129 Parking complaint 21 Patrol request 227 Property dispute 130 Prowler 25 Possession stolen property 1 Runaway juvenile 23 Recovery stolen prop 11 Repossession 1 Robbery 2 Search and rescue 20 School foot patrol 22 Gunshot complaint 136 Smoke Investigation 6 Sex offense 69 Sex offender registry 3 Suicidal person 71 Suspicious circumstances 526 Traffic collision multi veh 33 Treffic complaint 318 Traffic complaint 340 Trespassing 145 Traffic stops
Marine incident 27 Minor in possession 10 Missing person 40 Property damage complaint 121 Motor Vehicle Theft 34 Noise complaint 129 Parking complaint 21 Patrol request 227 Property dispute 130 Prowler 25 Possession stolen property 1 Runaway juvenile 23 Recovery stolen prop 11 Repossession 1 Robbery 2 Search and rescue 20 School foot patrol 22 Gunshot complaint 136 Smoke Investigation 6 Sex offender registry 3 Suicidal person 71 Suspicious circumstances 526 Traffic collision 333 Traffic complaint 318 Treffic complaint 405 Jail transport 340 Trespassing 145 Traffic stop <td< td=""></td<>
Marine incident 27 Minor in possession 10 Missing person 40 Property damage complaint 121 Motor Vehicle Theft 34 Noise complaint 129 Parking complaint 21 Patrol request 227 Property dispute 130 Prowler 25 Possession stolen property 1 Runaway juvenile 23 Recovery stolen prop 11 Repossession 1 Robbery 2 Search and rescue 20 School foot patrol 22 Gunshot complaint 136 Smoke Investigation 6 Sex offender registry 3 Suicidal person 71 Suspicious circumstances 526 Traffic collision 333 Traffic complaint 318 Treffic complaint 405 Jail transport 340 Trespassing 145 Traffic stop <td< td=""></td<>
Marine incident 27 Minor in possession 10 Missing person 40 Property damage complaint 121 Motor Vehicle Theft 34 Noise complaint 129 Parking complaint 21 Patrol request 227 Property dispute 130 Prowler 25 Possession stolen property 1 Runaway juvenile 23 Recovery stolen prop 11 Repossession 1 Robbery 2 Search and rescue 20 School foot patrol 22 Gunshot complaint 136 Smoke Investigation 6 Sex offense 69 Sex offender registry 3 Suicidal person 71 Suspicious circumstances 526 Traffic collision multi veh 33 Treffic complaint 318 Traffic complaint 405 Jail transport 340 Trespassing
Marine incident 27 Minor in possession 10 Missing person 40 Property damage complaint 121 Motor Vehicle Theft 34 Noise complaint 129 Parking complaint 21 Patrol request 227 Property dispute 130 Prowler 25 Possession stolen property 1 Runaway juvenile 23 Recovery stolen prop 11 Repossession 1 Robbery 2 Search and rescue 20 School foot patrol 22 Gunshot complaint 136 Smoke Investigation 6 Sex offense 69 Sex offense 69 Sex offender registry 3 Suicidal person 71 Suspicious circumstances 526 Traffic collision 333 Traffic complaint 31 Traffic complaint 405 Jail transport 340
Marine incident 27 Minor in possession 10 Missing person 40 Property damage complaint 121 Motor Vehicle Theft 34 Noise complaint 129 Parking complaint 21 Patrol request 227 Property dispute 130 Prowler 25 Possession stolen property 1 Runaway juvenile 23 Recovery stolen prop 11 Repossession 1 Robbery 2 Search and rescue 20 School foot patrol 22 Gunshot complaint 136 Smoke Investigation 6 Sex offense 69 Sex offender registry 3 Suicidal person 71 Suspicious circumstances 526 Traffic collision 333 Traffic complaint 33 Traffic complaint 405 Jail transport 340 Trespassing 14
Marine incident 27 Minor in possession 10 Missing person 40 Property damage complaint 121 Motor Vehicle Theft 34 Noise complaint 129 Parking complaint 21 Patrol request 227 Property dispute 130 Prowler 25 Possession stolen property 1 Runaway juvenile 23 Recovery stolen prop 11 Repossession 1 Robbery 2 Search and rescue 20 School foot patrol 22 Gunshot complaint 136 Smoke Investigation 6 Sex offense 69 Sex offender registry 3 Suicidal person 71 Suspicious circumstances 526 Traffic collision 333 Traffic complaint 33 Traffic stops 3,054 Traffic stops 3,054 Traffic stop criminal
Marine İncident 27 Minor in possession 10 Missing person 40 Property damage complaint 121 Motor Vehicle Theft 34 Noise complaint 129 Parking complaint 21 Patrol request 227 Property dispute 130 Prowler 25 Possession stolen property 1 Runaway juvenile 23 Recovery stolen prop 11 Repossession 1 Robbery 2 Search and rescue 20 School foot patrol 22 Gunshot complaint 136 Smoke Investigation 6 Sex offense 69 Sex offender registry 3 Suicidal person 71 Suspicious circumstances 526 Traffic collision 333 Traffic complaint 318 Traffic stops 3,054 Traffic stop criminal 158 Unwanted person
Marine incident 27 Minor in possession 10 Missing person 40 Property damage complaint 121 Motor Vehicle Theft 34 Noise complaint 129 Parking complaint 21 Patrol request 227 Property dispute 130 Prowler 25 Possession stolen property 1 Runaway juvenile 23 Recovery stolen prop 11 Repossession 1 Robbery 2 Search and rescue 20 School foot patrol 22 Gunshot complaint 136 Smoke Investigation 6 Sex offense 69 Sex offender registry 3 Suicidal person 71 Suspicious circumstances 526 Traffic collision 333 Traffic complaint 33 Traffic stops 3,054 Traffic stops 3,054 Traffic stop criminal
Marine İncident 27 Minor in possession 10 Missing person 40 Property damage complaint 121 Motor Vehicle Theft 34 Noise complaint 129 Parking complaint 21 Patrol request 227 Property dispute 130 Prowler 25 Possession stolen property 1 Runaway juvenile 23 Recovery stolen prop 11 Repossession 1 Robbery 2 Search and rescue 20 School foot patrol 22 Gunshot complaint 136 Smoke Investigation 6 Sex offense 69 Sex offender registry 3 Suicidal person 71 Suspicious circumstances 526 Traffic collision 333 Traffic stopin 33 Theft complaint 31 Traffic stops 3,054 Traffic stop criminal <
Marine İncident 27 Minor in possession 10 Missing person 40 Property damage complaint 121 Motor Vehicle Theft 34 Noise complaint 129 Parking complaint 21 Patrol request 227 Property dispute 130 Prowler 25 Possession stolen property 1 Runaway juvenile 23 Recovery stolen prop 11 Repossession 1 Robbery 2 Search and rescue 20 School foot patrol 22 Gunshot complaint 136 Smoke Investigation 6 Sex offense 69 Sex offender registry 3 Suicidal person 71 Suspicious circumstances 526 Traffic collision 333 Traffic complaint 318 Traffic stops 3,054 Traffic stop criminal 158 Unwanted person

Please note: Some categories were omitted because of low numbers. Deleted from both years are statistics for alarm general, bombing, broadcast, business check, error, mentally ill, new call, rape supression, RAD Standby and warrant arrest.



The map above shows how the Jefferson County Sheriff's Office divides the county up by districts for the purpose of reporting crimes by area. For example, N1 is south of Port Townsend. See Page XX for the crimes associated with that district in 2018.

MONTHS	2010	2011	2012	2013	2014	2015	2016	2017	2018	2019
January	26	35	50	54	37	20	61	47	97	111
February	28	47	51	63	60	37	163	58	53	46
March	27	34	49	100	49	58	131	65	55	
April	36	35	67	78	37	42	156	37	87	
May	21	37	53	68	39	22	61	44	50	
June	39	32	46	14	36	36	81	103	73	
July	32	52	58	0	40	53	60	56	52	
August	46	33	30	94	38	30	62	54	54	
September	36	48	61	63	47	41	67	51	43	
October	36	39	54	38	52	41	77	69	52	
November	43	18	42	48	29	36	61	35	72	
December	30	33	72	47	61	61	46	59	73	
Yearly Totals	400	443	633	667	525	477	1,026	678	761	

COUNTY INCEDENT REPORT

	JCSO	JCSO	JCSO	JCSO	JCSO	JCSO	JCSO	JCSO	JCSO	JCSO	JCSO	JCSO	JCSO	2018
	HR	N1	N2	N3	N4	N5	N6	S21	S22	S23	S24	S25	WE	TOTALS
911 Hangup	1	24	17	11	2	1	5	4	2	9	11	5	1	91
Abandoned vehicle Aircraft collision	1	18 1	22	4	5	2	6	2	2	7	8	5		82 1
Alarm general		66	105	3		31	62	6	2	15	33	25	1	349
Animal abuse	1	4	25	Ü	4	1	4	2	_	1	1	7	2	52
Animal bite	1	5	8		2		1	1			1	2	1	22
Animal noise		9	11		4	3	2		2	3	3	1	2	40
Animal injured		16	16		2	1	2		1	2	8	13		61
Animal other		20	41	4	13	2	6	5	4	3	9	11	2	120
Animal stray		53	89	3	10	8	9	7	4	3	8	12	2	208
Animal vicious	1	7	19	4	3		5	3	2	7	4	16	_	71
Area check	3	2	2				•	2		3	1	2	3	18
Assault Assist	1	5 38	32 113	10	4	12	2 22	1	5	2 17	2 21	7 21	2 9	58 282
Assist other agency	8	25	70	6	11 27	5	25	3 13	10	17	16	12	34	262
Boating complaint	0	1	1	O	21	5	25	15	10	11	1	IΖ	34	3
Broadcast		'	'								'	1		1
Burglary	4	19	41	2	5	4	16	7	2	6	14	20	1	141
Call out			2				4			2	2	1	3	14
Civil process served	1	61	136	9	25	10	24	7	4	20	9	34	4	344
Deputy contact req.	9	66	269	12	20	17	34	7	8	20	32	39	15	548
Code			1											1
Civil process attempt	11	82	115	9	15	18	24	7	2	21	14	29	7	354
Custody dispute		3	8		1		2	2			1	1		18
Damage to property		10	1		1	1	7	4	1	1	2	_		1
Death investigation		13	9	2	1	1	7	4	1	1 4	3	5	1	45
Disorderly conduct Disturbance		7	26 6	3			2			4 1	4	4	1	52 9
Disturbance Disabled vehicle		19	23		16	8	13	6	6	2	12	4	9	118
Domestic general		15	56	4	5	U	16	2	1	5	4	10	9	118
Drug investigation		11	63	7	3		3	_	2	7		1		90
DUI	1	21	45	1	4	2	9	3	2	1	3	•	1	93
Domestic violence		6	42	4	4	5	7	1	2	6	3	9	1	90
Domestic violence prop. damage	Э	1	5	3	1		2			1		2		15
Eviction		1		1								1		3
Field interview	8	65	234	8	13	5	39	8	9	12	25	19	23	468
Fire commercial		1	8	2			1	2				1		15
Fireworks		5	14	3	1	2	2	1			6	3		37
Follow up on prior cases	8	116	264	12	27	19	46	11	13	38	40	50	32	676
Foot patrol	1	1	29							1	1	4		33
Forgery Fraud		26	1 33	6	1	8	14		2	7	3	1 3	1	2 104
Harassment		18	53	2	6	1	8	4	1	8	5	16	4	126
Hazmat investigation		2	4	2	O	•	O	1	'	O	3	10	1	8
Informational report	2	18	28	3	7	1	8	6	1	5	7	12	10	108
Littering		7	11	1	4		4	2			2			31
Marine incident		2	4	3		1	1	2	1		1			15
Minor in possession			3									1		4
Missing person		6	8	8	1		7					3	3	36
Malicious mischief	2	13	38	3	2	3	1	2	1	4	5	11	1	86
Motor vehicle theft	2	3	7		2		3	1	1	3	_	4		26
Noise complaint		35	58		4	1	5	3	1	6	3	9	1	126
Parking complaint	2	7 47	11 83	2	9	1 7	2 25	1	1 6	1	10	1 15	7	25 230
Patrol request	2	13	61	2	3	2	3	5 2	б	10 3	12 8	7	7 1	105
Property dispute Prowler		5	5	2	1	2	1	2		1	2	1	ı	18
Possession stolen property		J	3		'	2	ı	1		ı	2			1
Rage aggression delirium			2					'						2
RAD standby			_				1							1
Runaway juvenile		2	5				4		1	2		2		16
Recovery stolen property			8		1		1		2	2	4	3		21
Repossession				1										1
Search and rescue		2		2		2	1			2	2	1		12
School foot patrol			8		_				_		6	1	_	15
Gun shot complaint		34	21	2	7	3	9	3	5	6	11	11	5	117
Smoke investigation	2	1	10				1		1	1	2	2	2	5
Sex offense	2	8	19	1	1	2	1	Г	1	3	3	2	1	40
Suicidal Suspicious circumstances	1	13 80	21 194	1 5	1 12	3 11	5 38	5 15	5	2 28	6 26	5 29	1 13	63 457
Traffic collision		37	69	6	39	10	22	4	12	28 6	23	29 14	8	250
Traffic collision multi veh.		5	3	U	39	2	6	4	1	U	3	3	Ü	26
Theft	2	35	108	4	15	4	14	7	5	10	10	36	6	256
Threats	1	7	52		.5	3	9	3	_	3	9	8	, , , , , , , , , , , , , , , , , , ,	95
Traffic complaint	3	60	111	3	42	28	47	3	12	18	21	7	11	366
Jail transport			443	_	_			1		1				445
Trespassing		10	57	6	7	1	3	5	1	4	8	11	1	114
Traffic stop	5	329	1,616	17	262	113	164	99	119	139	178	83	375	3,499
Traffic stop criminal		20	86		15	1	9	8	6	5	6	3	7	166
Unwanted person		19	55	4			6	1	1	4	1	9		100
Verbal dispute	1	7	53	3	3		1	1		3	1	4-		73
Violation court order	1	6	28	2	1	1	2	1	2	3	1	17	3	68
Vessel stop	2	17	4	1	г	7	1	3		1.4	4	12	2	38
Warrant arrest Water rescue	2	47 2	143	2	5		28 1	5	1	14	12 3	13 2	3	274 10
Welfare check	4	49	195	5	27	18	44	15	3	20	3 18	34	11	443
Inmate work release	4	43	195	3	21	10	44	15	1	20	10	34	П	443 17
	01	1.000		212	700	202	000	220		FFC	707	755	625	
Grand Total	91	1,800	5,700	212	709	392	902	329	280	556	707	755	635	13,068

CRIME STATISTICS

2018 SUMMARY OF INCIDENTS

The following incident summary shows the types and numbers of incidents troppers with the Washington State Patrol responded to in 2018. Please note that some types of incidents have been eliminated from this list. The total number is accurate, but does not reflect all the types of calls the department responded to in 2018.

Driving while under the influence arrests:

44

Electronic device contacts:

93

Speed contacts:

2,385

Stolen vehicles recovered:

2

Collisions:

288

Fatality collisions:

7

Serious injury collisions:

13

Injury collisions:

46

Property damage collisions:

187

Non-reportable collision:

23

Unable to locate collisions:

12

"Contacts" is what the violation was, and the driver either received a warning or an infraction.

PT CRIME

Incident Type	Jan #	uary %	Febru	uary %	Mar	ch %	Apr	il %	May #	/ %	June	e %	July #		Aug	ust %	Septe	ember %	Octo	ober %	Nove	mber %	Dece	mber %	Yearly Totals
911	18	9.0	14	7.0	10	5.0	9	4.5	20	10.0	17	8.5	10	5.0	12	6.0	19	9.5	25	12.5	24	12.0	22	11.0	200
ABDV	5	9.4	3	5.7	6	11.3	12	22.6	0	0.0	1	1.9	2	3.8	8	15.1	2	3.8	4	7.5	5	9.4	5	9.4	53
AIRC Alarm Burglary	0	0.0	0	0.0	0	0.0	0	0.0	0	0.0	0	100.0	0	0.0	0	0.0	0	0.0	0	0.0	0	100.0	0	0.0	1
Alarm General	18	7.1	25	9.8	20	7.8	21	8.2	16	6.3	21	8.2	25	9.8	20	7.8	24	9.4	19	7.5	22	8.6	24	9.4	255
ANIA	2	3.7	2	3.7	2	3.7	3	5.6	6	11.1	2	3.7	14	25.9	8	14.8	3	5.6	6	11.1	5	9.3	1	1.9	54
ANIB ANII	1	0.0 1.6	4	16.7 6.3	3	8.3 4.7	3	0.0 4.7	7	25.0 10.9	11	16.7 17.2	6	9.4	6	16.7 9.4	7	10.9	9	0.0 14.1	5	0.0 7.8	2	16.7 3.1	12 64
ANIN	1	1.9	1	1.9	1	1.9	3	5.6	5	9.3	12	22.2	10	18.5	5	9.3	5	9.3	5	9.3	5	9.3	1	1.9	54
ANIO	3 6	3.7	4 7	4.9	5	6.2	4 9	4.9	12	14.8	10	12.3	9	11.1	14	17.3	5 14	6.2	9	11.1	1	1.2	5	6.2	81 106
ANIV ANIV	9	5.7 21.4	2	6.6 4.8	9	8.5 2.4	1	8.5 2.4	7	8.5 16.7	12 5	11.3 11.9	15 4	14.2 9.5	7	2.8 16.7	2	13.2 4.8	3	9.4 7.1	1	3.8 2.4	8	7.5 0.0	42
AREA	4	2.4	3	1.8	6	3.6	3	1.8	9	5.3	20	11.8	10	5.9	13	7.7	10	5.9	25	14.8	27	16.0	39	23.1	169
ASSA Assist	10 30	10.2 9.9	14 22	14.3 7.3	7 25	7.1 8.3	6 18	6.1 6.0	17	8.2 5.6	12 25	12.2 8.3	4 32	4.1 10.6	11 25	11.2 8.3	23	2.0 7.6	13 33	13.3 10.9	8 27	8.2 8.9	3 25	3.1 8.3	98 302
Assist Other	3	3.8	9	11.4	4	5.1	6	7.6	4	5.1	5	6.3	11	13.9	11	13.9	6	7.6	6	7.6	7	8.9	7	8.9	79
BOAT	1	100.0	0	0.0	0	0.0	0	0.0	0	0.0	0	0.0	0	0.0	0	0.0	0	0.0	0	0.0	0	0.0	0	0.0	1
BURG Call Out	7	14.9	6	12.8	5	10.6 0.0	5	10.6	1	2.1 0.0	3	6.4 0.0	4	8.5 50.0	2	4.3 0.0	4	0.0	1 0	2.1	6	12.8	3	6.4 50.0	47
CIVP	8	5.2	12	7.8	17	11.1	15	9.8	12	7.8	11	7.2	8	5.2	14	9.2	15	9.8	17	11.1	16	10.5	8	5.2	153
CNPO	48	6.9	35	5.1	57	8.2	58	8.4	61	8.8	59	8.5	66	9.6	66	9.6	59	8.5	63	9.1	63	9.1	56	8.1	691
CP	2 6	12.5 33.3	1	6.3	0	0.0	1	12.5 5.6	0	0.0 5.6	2	12.5 11.1	0	0.0 5.6	1	12.5 5.6	0	0.0	4	25.0 22.2	2	12.5 11.1	1	6.3 0.0	16 18
Death	1	4.3	1	4.3	3	13.0	2	8.7	1	4.3	3	13.0	4	17.4	1	4.3	3	13.0	1	4.3	2	8.7	1	4.3	23
DISC	6	5.5	2	1.8	7	6.4	2	1.8	9	8.3	11	10.1	16	14.7	13	11.9	15	13.8	11	10.1	10	9.2	7	6.4	109
DISV	2	8.7 3.9	2	13.0 3.9	7	13.0 13.7	4	8.7 7.8	5	8.7 9.8	4	17.4 7.8	1	17.4 2.0	8	0.0 15.7	4	7.8	1 6	4.3 11.8	6	4.3 11.8	2	4.3 3.9	23 51
DOMG	10	15.4	2	3.1	4	6.2	7	10.8	10	15.4	5	7.7	5	7.7	5	7.7	1	1.5	4	6.2	5	7.7	7	10.8	65
DRUG DUI	7	7.4 9.1	5 9	9.3	4 5	7.4 6.5	3 6	5.6 7.8	3	5.6 11.7	5	9.3	4	7.4 11.7	7	7.4 9.1	7 6	13.0 7.8	3 5	5.6 6.5	9 5	16.7 6.5	3 6	5.6 7.8	54 77
DV	5	7.1	11	15.7	7	10.0	3	4.3	3	4.3	6	8.6	6	_	6	8.6	13	18.6	2	2.9	3	4.3	5	7.8	70
DVMM	2	33.3	1	16.7	0	0.0	0	0.0	0	0.0	1	16.7	0	0.0	1	16.7	0	0.0	1	16.7	0	0.0	0	0.0	6
ERROR EVIC	0	0.0	1	14.3	3	42.9 0.0	1	14.3	0	0.0	0	0.0	1	14.3	1	14.3 100.0	0	0.0	0	0.0	0	0.0	0	0.0	7
FI	39	5.5	39	5.5	69	9.7	83	11.7	54	7.6	71	10.0	50	7.0	56	7.9	52	7.3	49	6.9	49	6.9	100	14.1	711
Fire Alarm	0	0.0	0	0.0	1	33.3	0	0.0	1	33.3	0	0.0	0	0.0	0	0.0	1	33.3	0	0.0	0	0.0	0	0.0	3
Fire Commercial Fireworks	0	0.0 22.2	0	14.3	0	7.1	0	0.0	0	7.1	1	7.1	3	21.4 44.4	1 2	7.1 22.2	0	7.1	0	0.0	0	0.0	4	28.6	14
FIRI	0	0.0	0	0.0	0	0.0	0	0.0	0	0.0	0	0.0	0	0.0	0	0.0	1	100.0	0	0.0	0	0.0	0	0.0	1
FOL Foot Patrol	66	10.0	50	7.6	53	8.0	57	8.6	36	5.4	45	6.8	46	6.9	59	8.9	75	11.3	65	9.8	65	9.8	45	6.8	662
Forgery	22	4.4 100.0	26 0	5.2 0.0	42	8.4 0.0	48 0	9.6	69	13.8	71 0	14.2 0.0	46 0	9.2	49	9.8	43	0.0	24	4.8 0.0	27 0	5.4 0.0	32 0	6.4 0.0	499
Fraud	4	6.8	8	13.6	3	5.1	4	6.8	7	11.9	3	5.1	6	10.2	6	10.2	4	6.8	4	6.8	4	6.8	6	10.2	59
Harrassment Hazmat	9	8.2 12.5	3	2.7	12	10.9 6.3	6	5.5 18.8	4	3.6 6.3	7	6.4 6.3	15 2	13.6 12.5	18	16.4 12.5	11	10.0	11	10.0	6	5.5 12.5	8	7.3 6.3	110 16
Hit and Run	0	0.0	0	0.0	0	0.0	0	0.0	0	0.0	0	0.0	1	7.7	2	15.4	2	15.4	4	30.8	1	7.7	3	23.1	13
IMPD	0	0.0	0		-	0.0	0		1	100.0	0	0.0	0				0	0.0	-	0.0		0.0	0	0.0	1
INFO	2	3.1 11.1	7	10.8	3	4.6 0.0	6	9.2	5	7.7	3	4.6 0.0	7	10.8	1 2	1.5 22.2	6	9.2	12 1	18.5 11.1	11	16.9 22.2	2	3.1 0.0	65 9
MARI	0	0.0	1	14.3	0	0.0	1	14.3	0	0.0	2	28.6	0	0.0	1	14.3	1	14.3	0	0.0	1	14.3	0	0.0	7
MIP	1	33.3	0	0.0	1	33.3	1 5	33.3 20.0	0	0.0	0	0.0	0	_	0	0.0	0	0.0	0 5	0.0	0	0.0	0	0.0	3 25
MISS MMIS	8	4.0 8.8	4	4.0	7	16.0 7.7	9	9.9	6	0.0 6.6	4	8.0 4.4	10	12.0 11.0	10	11.0	9	9.9	8	20.0	10	4.0 11.0	6	4.0 6.6	91
Motor Vehicle	4	16.7	0	0.0	1	4.2	1	4.2	2	8.3	1	4.2	2	8.3	3	12.5	4	16.7	2	8.3	2	8.3	2	8.3	24
New Call NOIS	0 5	0.0 5.5	0	0.0 8.8	8	0.0 8.8	6	0.0 6.6	9	9.9	9	9.9	11	0.0 12.1	0 15	0.0 16.5	0 5	0.0 5.5	1	100.0	3	0.0 3.3	9	0.0 9.9	91
PARK	16	5.6	9	3.2	13	4.6	19	6.7	21	7.4	15	5.3	41	14.4	37	13.0	27	9.5	30	10.6	20	7.0	36	12.7	284
PATR PROP	7	2.9	17 17	7.1	15	6.3	19	7.9	19	7.9	19	7.9	25	10.4	30	12.5	26	10.8	26	10.8	16	6.7	21	8.8	240
Prowl	19	8.4 0.0	17	7.5 7.7	12	5.3 7.7	16 0	7.0	22	9.7	24	10.6 7.7	22 6	9.7 46.2	31	13.7 7.7	20	8.8 15.4	15 0	6.6 0.0	14	6.2 0.0	15 1	6.6 7.7	227 13
PSP	0	0.0	1	100.0	0	0.0	0	0.0	0	0.0	0	0.0	0	0.0	0	0.0	0	0.0	0	0.0	0	0.0	0	0.0	1
RAD STANDBY	0	0.0	0	0.0 20.0	0	0.0	0	0.0	1	14.3	0	0.0	0	0.0 80.0	0	0.0	0	0.0	0	0.0	3	42.9 0.0	3	42.9 0.0	7 5
RAJ	3	21.4	1	7.1	1	7.1	2	14.3	0	0.0	1	7.1	0	0.0	0	0.0	3	21.4	0	0.0	3	21.4	0	0.0	14
RCSP	2	28.6	0	0.0	0	0.0	0	0.0	0	0.0	1	14.3	1	14.3	0	0.0	2	28.6	1	14.3	0	0.0	0	0.0	7
ROB SAR	0	33.3 0.0	1	33.3 16.7	0	0.0 16.7	0	0.0	0	0.0	0	0.0	0	0.0 16.7	0	0.0	2	33.3 33.3	0	0.0 16.7	0	0.0	0	0.0	3 6
SFP	0	0.0	0	0.0	0	0.0	0	0.0	0	0.0	0	0.0	0	0.0	0	0.0	1	50.0	0	0.0	0	0.0	1	50.0	2
SHOT Smoke	3	13.0	1	4.3 0.0	3	13.0	0	0.0	0	8.7 0.0	2	8.7 0.0	2	8.7 0.0	2	8.7 100.0	0	0.0	1 0	4.3 0.0	2	8.7 0.0	5	21.7 0.0	23
SOFF	5	25.0	2	10.0	0	0.0	2	10.0	1	5.0	2	10.0	0		2	100.0	0	0.0	\vdash	20.0	2	10.0	0	0.0	20
SUIC	6	11.8	4	7.8	3	5.9	3	5.9	6	11.8	6	11.8	5	9.8	1	2.0	5	9.8	6	11.8	2	3.9	4	7.8	51
TC	28 11	8.3 5.9	16 13	4.7 7.0	26 15	7.7 8.1	33 14	9.8 7.5	19 21	5.6 11.3	26 17	7.7 9.1	27 18	8.0 9.7	33 18	9.8 9.7	35 15	10.4	27 16	8.0 8.6	27 13	8.0 7.0	40 15	11.9 8.1	337 186
TC-Multi	1	33.3	0	0.0	0	0.0	0	0.0	0	0.0	1	33.3	0	_	0	0.0	1	33.3	0	0.0	0	0.0	0	0.0	3
TCIN	0	0.0	0	0.0	0	0.0	0	0.0	0	0.0	0	0.0	2	50.0	2	50.0	0	0.0	0	0.0	0	0.0	0	0.0	4
TEST	0 28	12.3	10	0.0 4.4	9	0.0 3.9	0 18	0.0 7.9	18	0.0 7.9	31	0.0 13.6	20	33.3 8.8	18	7.9	18	7.9	2 20	66.7 8.8	23	10.1	0 15	0.0 6.6	228
THREATS	6	8.0	8	10.7	8	10.7	8	10.7	4	5.3	6	8.0	5	6.7	3	4.0	4	5.3	10	13.3	8	10.7	5	6.7	75
TRAF	23	8.6	19	7.1	17	6.4	16	6.0	25	9.4	18	6.8	30	11.3	27	10.2	20	7.5	22	8.3	23	8.6	26	9.8	266
TRAN TRES	5	12.5 5.7	3	0.0 3.4	5	12.5 5.7	6	0.0 6.9	1	12.5 1.1	5	0.0 5.7	1 8	12.5 9.2	10	0.0 11.5	0 15	17.2	10	12.5 11.5	2 4	25.0 4.6	15	12.5 17.2	8 87
TS	322	9.1	274	7.7	328	9.3	346	9.8	383	10.8	332	9.4	301	8.5	215	6.1	135	3.8	274	7.7	295	8.3	334	9.4	3539
TSCR	4	6.8	6	10.2	9	15.3	5 7	8.5 6.7	6	10.2	4	6.8	4 7	6.8	4	6.8	3	5.1	4	6.8	5	8.5 5.7	5	8.5	59
UNWA VERB	1	5.7 2.6	6	5.7 7.9	12	11.4 7.9	6	6.7 15.8	7	8.6 18.4	2	3.8 5.3	2	6.7 5.3	8	7.6 7.9	12	11.4 2.6	15 5	14.3 13.2	6	5.7 2.6	13 4	12.4 10.5	105 38
VOC	5	12.2	3	7.3	3	7.3	4	9.8	3	7.3	4	9.8	1	2.4	5	12.2	8	19.5	2	4.9	1	2.4	2	4.9	41
WA WARR	13	0.0 9.6	0	0.0 4.4	0	0.0 8.1	0 14	0.0	0	0.0 5.9	0	0.0 5.9	0	0.0 8.1	1 15	100.0	0	0.0	0 23	0.0 17.0	0	0.0 4.4	9	0.0 6.7	135
Water	1	12.5	0	0.0	1	12.5	2	25.0	1	12.5	1	12.5	0	0.0	1	12.5	0	0.0	0	0.0	0	0.0	1	12.5	8
WELF	37	9.0	24	5.8	25	6.1	41	10.0	34	8.3	36	8.8	37	9.0	34	8.3	28	6.8	32	7.8	41	10.0	42	10.2	411
Total:	942	8.0	799	6.7	950	8.0	1021	8.6	1048	8.9	1062	9.0	1070	9.0	1006	8.5	864	7.3	1026	8.7	973	8.2	1077	9.1	11838

STATISTICS

2018 **SUMMARY OF INCIDENTS**

The following incident summary shows the types and numbers of incidents that officers with the Port Townsend Police Department responded to in 2018. Please note that some types of incidents have been eliminated from this list. The total number is accurate, but does not reflect all the types of calls the department responded to in 2018.

911 investigation

200

Abandoned auto

53

Airplane incident

Animal abuse

54

Animal bite

12

Animal injured

64

Animal noise

54

Animal stray

106

Animal vicious

42

Assault

98

Area check

169

Boat patrol

Burglary

47

Missing person

25

Malicious mischief

91

Noise complaint

91

Parking complaint

284

Patrol request

240

Property-lost, found

227

Rage aggression delirium

Runaway

14

Recovered stolen property

Robbery

3

Search & rescue law enforcement

6

School foot patrol

2

Shots heard

23

Sex offense

20

Suicide attempts/threats

51

Suspicious activity

337

Theft

228

Traffic Stop

3,539

Trespassing

87

Traffic collision

186

Welfare check

411

TOTAL:

11.838

PET LICENSING

Cats in 2018

Adopted: 218

Return to Owner: 18

Agency Transfer (out): 26

Dogs in 2018


Adopted: 131

Return to Owner: 172 Agency Transfer (out): 11

Dog licenses issued in 2018

Port Townsend: 359 Jefferson County: 748

Jefferson County Kennel Licenses: 6 Port Townsend Kennel Licenses: 1



Dog adoption numbers greatly increased — this is because there was space (due to a great spay/neuter rate in Jefferson County) to transfer in dogs from shelters that would have been euthanized for space.

EMPLOYMENT



The unemployment rate in Jefferson County as of December 2018 was 5.9%. The unemployed can get help finding a job and resources by WorkSource Washington, 915 Sheridan St. Suite 201, Port Townsend. Leader photo by Chris McDaniel

EMPLOYMENT DEC. 2018:

Civilian labor force: 12,395 Employed: 11,662 Unemployed: 733

AVERAGE HOURLY WAGES IN 2018

Lowest paid 10% of jobs: \$11.03 Median: \$21.27 Highest paid 10% of jobs: \$65.60

LIVING UNDER POVERTY LINE

2013 to 2017: 12.8%

CHILDREN LIVING IN POVERTY:

2013-17 20.2%

2017 ANNUAL AVERAGE WAGE: \$38,830

Agriculture, forestry and hunting: **\$35,281**

Crop production: **\$19,334**

Animal production:

\$42,975

Other industries:

\$42,690

Utilities:

\$86,935

Construction:

\$42,813

Construction of buildings:

\$40,360

Heavy and Civil engineering:

\$53,186

Specialty Trade and Contractors:

\$39,507

Manufacturing:

\$53,432

Food manufacturing:

\$21,896

Beverage and tobacco manufacturing:

\$18,129

Printing and related support services:

\$23,033

Nonmetallic mineral product manufacturing:

\$77,387

Fabricated metal product manufacturing:

\$36,450

Other industries:

\$69,539

Wholesale trade:

\$37,152

Retail trade:

\$26,362

Transportation and warehousing:

\$34,941

Information:

\$41,933

Finance and Insurance:

\$50,224

Real Estate:

\$24,314

Professional and technical services -

\$50,284

Education:

\$27,156

4_1,100

Health care:

\$28,954

Arts, entertainment and recreation

\$14,393

Food services:

\$17,499

Government:

\$53,752

WORKSOURCE

WorkSource helps individuals and businesses with employment.
Call 360-379-4401. Employers may reach a business representative by dialing 360-337-4812 or by sending an email to jeffersonbusiness@esd.wa.gov.

Online see worksourcewa.com



HELPING GROW THE LOCAL ECONOMY

Peninsula is small enough to care, and big enough to help.



1250 W Sims Way • Port Townsend, WA • In the QFC Parking Lot

www.pcfcu.org • 800.426.1601 • 360.385.5575



MILLER ASHMORE

REAL ESTATE

info@millerashmore.com • 360.385.7348 • www.millerashmore.com



L-R: Max Schuster, Sabin Force, Ashley Jones, Joe Daubenberger, Kevin Miller, Beth Ross, Jeff Ashmore, Susie Haynes, Michael Laughlin

Your #1 Local, Independent Real Estate Firm.

Our firm and our brokers are true locals. We know the Olympic Peninsula!

Contact us today:

360.385.7348 info@millerashmore.com

842 Washington St. #104

Port Townsend, Washington 98368

